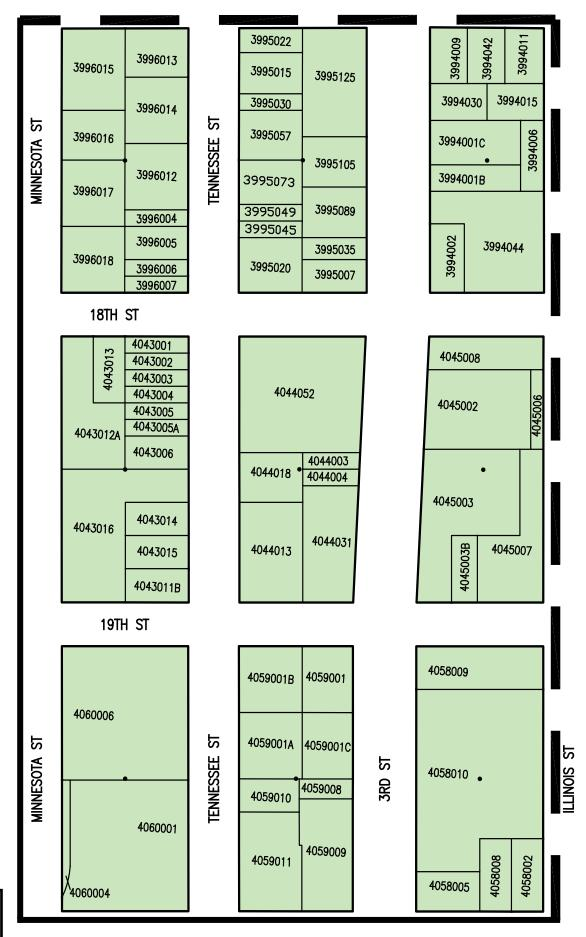




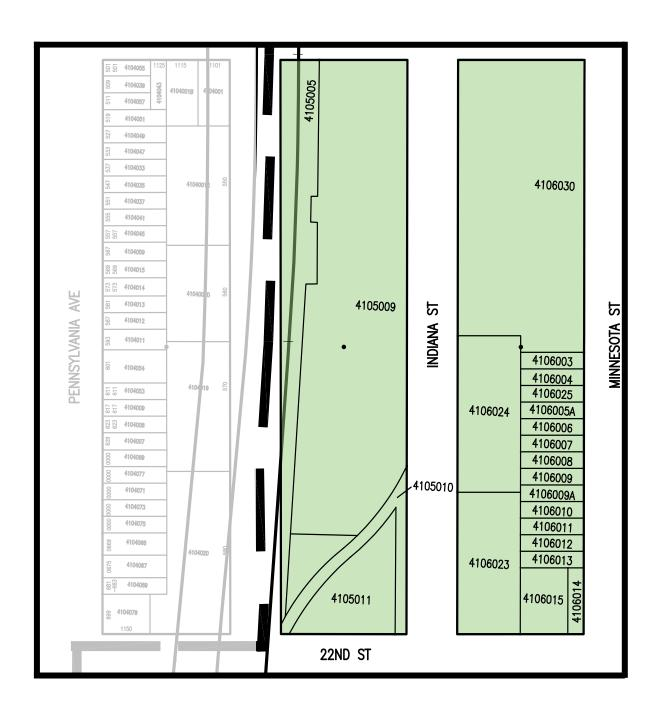
Dogpatch- North: Map Quadrant 1

Quandrant boundaryDistrict boundary

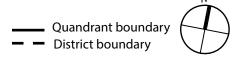


Quandrant boundaryDistrict boundary



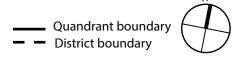


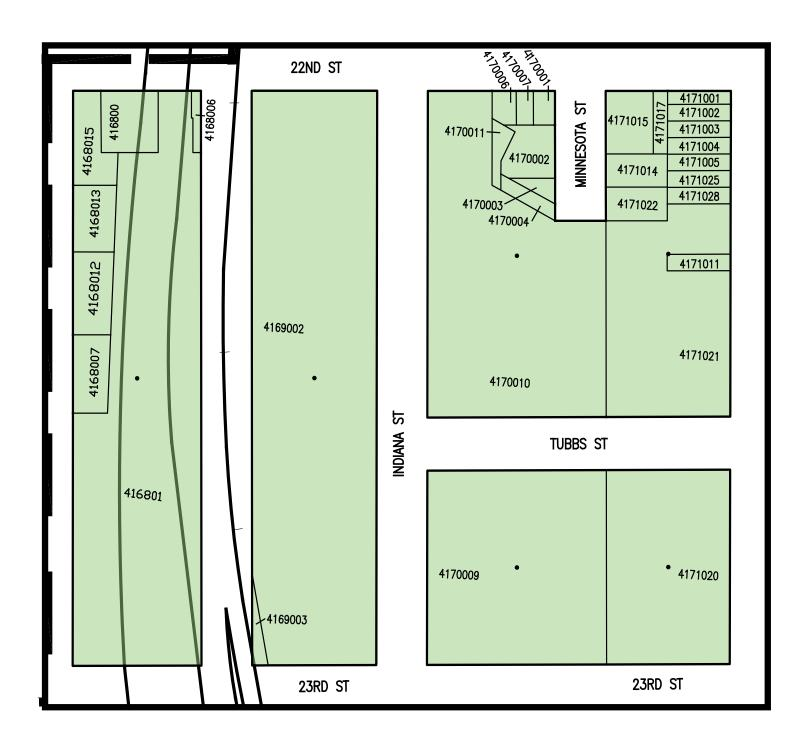




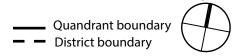
						20TH ST		
MINNESOTA ST	4107026		IENNESSEE ST	4108017	4108037	3RD ST		
	4107048			4108036				
		2M 4107002N 2L 4107002K 23 4107002J		4108018	4108003A 4108003			
				4108022	4108003R			
	4107000			4108003E	4108003B			
	4107022 4107002M			4108003P	41080030 			
	4107002L 4107023			4108003H				l _
	4107002F 4107002F	4107002F 4107002B		4108015 •			•	
	4107002G 4107002H	4107002C 4107002I	Œ	4108038			4109001	
	4107021	4107058 4107004 4107005		4108003C	4108003F			
	4107020 4107019				4108003M			-
	+107010			4108014A 4108014				l _
	4107006			4108014	——//1/100007 i l			
				4108032 4108011	4108003L			N
				4108010				
	4107018	4107007		4108009	4108003N			-
	4107017 9 107017	4107008		4108034	4108003D			_
	4107016 4107015 4107014 4107013	4107012 4107011 4107010 4107009		4108021 4108020	4108006 4108005 4108004			
	14 14 14 14 14 14 14 14 14 14 14 14 14 1	41 41 410		14	414			
							22ND ST	

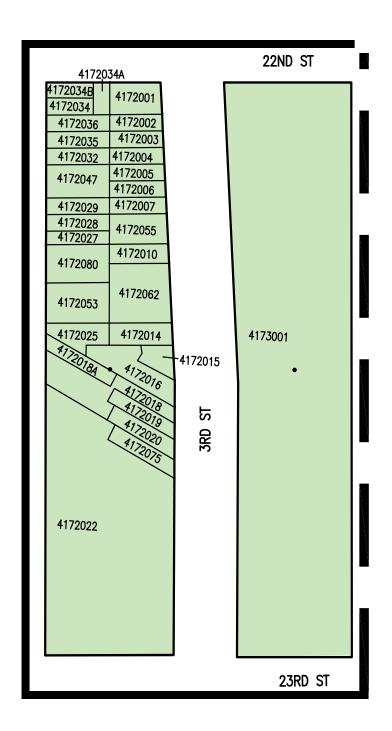




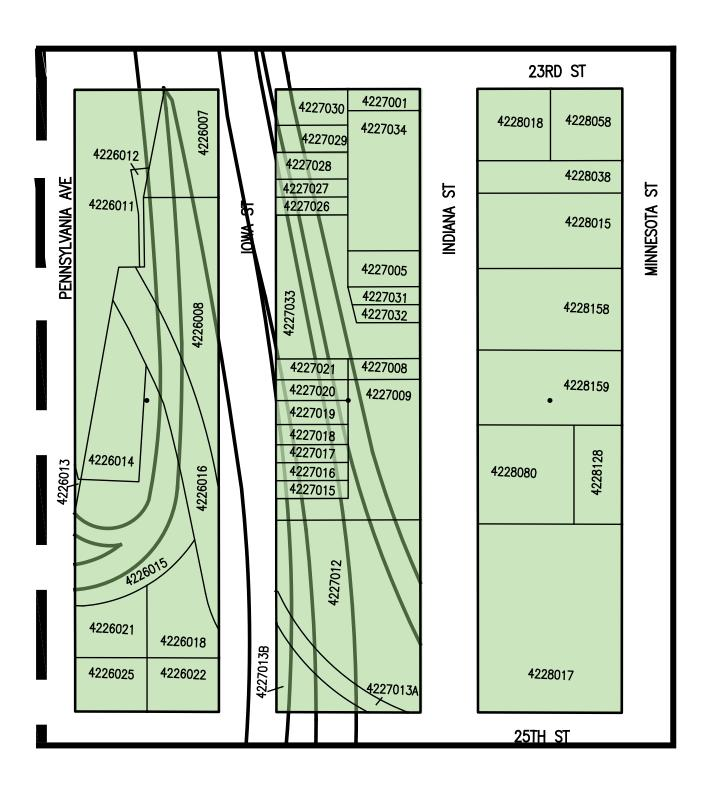




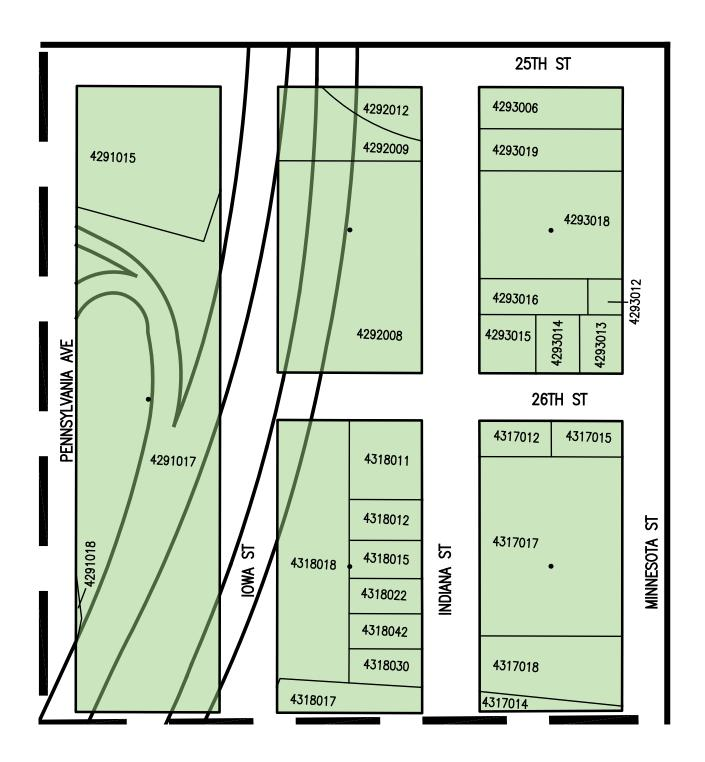




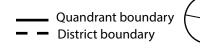


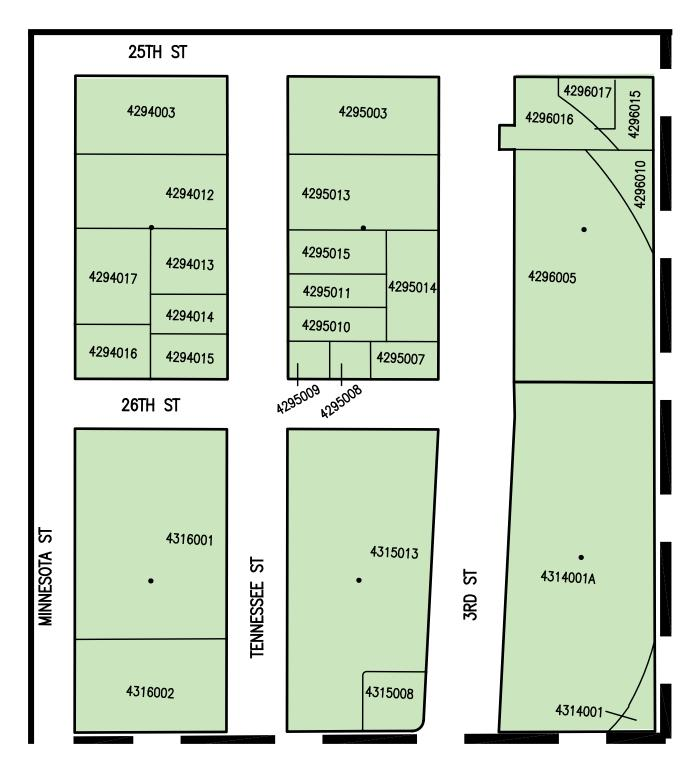














Dogpatch- South: Map Quadrant 10