Mackay Isaac Whitsunday ► 2021

REGIONAL EC PROFILE



www.greaterwhitsundayalliance.com.au

MIW Region

Current population of 174,816, conservatively expected to grow to over 187,398 by 2030

\$42,298 billion total output

Nearly \$40 billion in projects listed for development in the Mackay region

15,552 local businesses (June 2020)

Low unemployment rate of 4.3% (June 2021)

Largest mining region in Queensland

Mackay

Current population is 117,902 - increasing to 137,915 by 2041

9,917 local businesses (June 2020)

\$17.164 billion total output

Low unemployment rate of 5.4% (March 2021)

\$370,000 median house price VS QLD median house price of \$490,000 (Dec 2020)

technology and services (METS) sector

Gateway to the Great Barrier Reef with 74 Whitsunday Islands to explore

Whitsunday

Current population is 35,927, expected to grow to 39,847 by 2041

3,833 local businesses (June 2020)

\$5.826 billion in total output

Low unemployment rate of 5.8% (March 2021)

\$350,000 median house price VS QLD median house price of \$490,000

CONTENTS

L. **Executive Summary** Page 4.

2. **Region Overview** A. Map B. Area (km²) C. LGAs **D.** Population i. Age ii. % of Qld Page 6.

Labour Force A. Employment i. Unemployment rate ii. Industry

Page 16.

A. Housing i. Median house prices ii. Population by mortgage payments iii. Rental prices iv. Building approvals B. Liveability

5.

ii. Arts, culture and events

Page 22.

7. Regional **Economic Drivers** A. Resources **B. METS** C. Agriculture D. Tourism **E.** Construction Page 33.

8 **The Future** Page 34.

SNAPSHOT OF THE REGION

Isaac **Current population**

is 20,987, expected to grow to 21,446 by 2041

Non-resident population of 10,580 at any point in time

1,802 local businesses (June 2020)

\$19.356 billion total Output

Low unemployment rate of 2% (March 2021)

\$250,000 median house price, VS QLD median house price of \$490,000



3. Economy A. GRP **B. By industry** i. Key Industry Output Report ii. All industry (Comparison to Page 12.

Housing and Liveability

6. **Economic Enablers** A. Location **B. Natural Assets** C. Infrastructure D. Innovation & Technology E. Liveability Page 30.

1 Executive Summary




Gross Regional Product Increase from \$23.6b



+ 55%

Increase in value of Non-Residential Building approvals



Total Output Increase from \$41,99b



4.3%

Regional **Unemployment Rate**

Greater Whitsunday is a region at the forefront of capitalising on new opportunities relating to our key strengths in mining, METS and agriculture.

In the last 12 months the region has considerably progressed its transformative agenda being named a bio-foods hub for Queensland, with Abbot Point becoming the home base to a new low orbit satellite launch facility, and the implementation of autonomous haulage at several Bowen Basin mining sites.

The region's Gross Regional Product increased by over 7% to \$23.8b to June 2020, led by the mining sector which recorded an impressive \$0.951b increase in GRP to reach \$20.391b. All key industry sectors have maintained or recorded GRP growth with total outputs growing to \$42.29b (up from \$41.9b to June 2019).

The region's per capita Gross Regional Product is \$140.333 (compared to the Queensland per capita Gross State Product of \$76.955) demonstrating that our region's contribution to the State is significant given our size, and reinforces our position as a regional economic powerhouse.

The regional unemployment rate remains low (4.3% June 2021) and well below that of Queensland (5.1% June 2021), indicating the regional economy is performing strongly.

Covid-19 impacts

No discussion about the economy in 2020 is complete without consideration of the impact of COVID-19. The resources sector largely cushioned the Mackay Isaac Whitsunday region from COVID-19 impacts, with jobs marginally up from pre-COVID-19 levels in March 2021.

Isaac	
Mackay	
Whitsunday	

SOURCE: REMPLAN Covid-19 Tool

On a positive note, the real estate sector remained very positive for Mackay and Isaac especially, with both regions reporting solid increases in median house prices. Unit prices have increased in all LGAs, indicating more confidence in the region. This increased real estate activity has also positively flowed through to the number of residential building approvals, particularly in the Isaac Regional Council area.

The rental yield remains strong across the region - greater than 5% across all three LGAs, with many investors capitalising on the significant rental demand.



Transformation underpins all of GW3's projects as we look for better ways to capitalise on our strengths. Our focus on biofutures is an example of this, leveraging our world-class capabilities in METS and agriculture, as well as our location and infrastructure to create new sustainable economic opportunities for our region.

Kylie Porter, CEO, Greater Whitsunday Alliance (GW3)

The information from REMPLAN in this report is a representation of the 12-month period from June 2019 to June 2020.

Jobs Prior to COVID-19	Jobs March 2021	Net Impact
21,462	21,695	+1.1%
47,975	48,324	+0.7%
15,805	15,711	-0.6%



A. Map

Greater Whitsunday region spans 90,354 km²



B. Area (km²)

The Greater Whitsunday region spans an area of 90,354 km² from St Lawrence in the south, to Bowen in the north and beyond Clermont in the west.

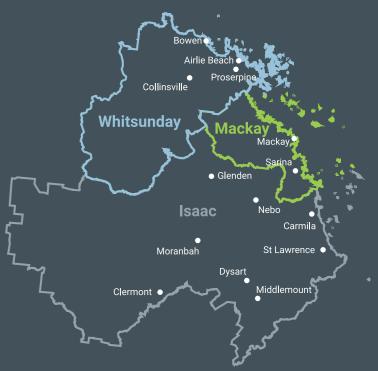
23,863km² Whitsunday 7,622km² Mackay 58,869km² Isaac _____

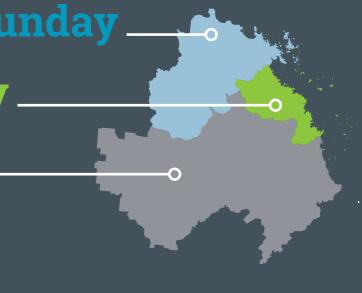
Our region is diverse and large - more than four times the size of South East Queensland with only 5% the population. We contribute more GRP per capita to the Queensland Government than any other region in the State. Greg Williamson, Mayor, Mackay Regional Council

The Isaac region is one of the largest coal and beef producing regions in Australia. Our industries are diverse and resilient, from our seams of coal, which help forge steel and generate electricity, to our topclass beef, grains, cane, and aquaculture; We embrace innovation as a transformational region through mining rehabilitation, bio-economies and exporting Isaac's knowledge and skills. Our enabled infrastructure sets the foundation for future growth and prosperity.

Anne Baker, Mayor, Isaac Regional Council

The Whitsunday region is a diverse and unique part of the world with tourism, agriculture and mining forming our three economic pillars. Post COVID-19, we can boast a growing tourism sector, a booming mining industry and Australia's largest winter growing crop which puts the Whitsundays in pole position for future economic growth and success. Andrew Willcox, Mayor, Whitsunday Regional Council






C. LGAs

Mackay

The Mackay region is home to a diverse and vibrant community with rural and coastal living opportunities in 30 townships, small rural settlements and rural residential areas. The Mackay regional local government area is one of the fastest growing in Queensland, with a population of over 117,902 people. The region's prosperous economy is expected to continue to drive strong population growth over the next 20 years.

Only an hour's flight from Brisbane, the Mackay region boasts an enviable lifestyle and a buoyant economy with the benefits of a fast-growing coastal city. Its coastal location is complemented by its spectacular natural environment. This includes 31 beautiful beaches, a picturesque blue river and a pristine rainforest hinterland.





Isaac

31,567 estimated full-time equivalent population



31 operating coal mines

The Isaac local government spans an area of 58,869 km² in Central Queensland, from the coast area to the coalfields. Located 1,000km north-west of Brisbane and 900km south of Cairns, with access to world class export infrastructure, the area is strategically placed to capitalise on the economic opportunities associated with the rise of Asia.

The estimated resident population is 20,987, although with an additional 10,580 resource sector workers housed in temporary accommodation at any one time, the full-time equivalent population is estimated at 31,567. The Isaac LGA hosts 31 operating coal mines and an additional 15 in either care and maintenance, construction or advanced stages of approval. Agriculture is also another key industry for the region, with a thriving beef industry.

Whitsunday

The Whitsunday region encompasses a total land area of 23,863 km² and includes the major townships of Airlie Beach, Bowen, Cannonvale, Collinsville and Proserpine and is home to approximately 35,927 permanent residents. As the gateway to the Great Barrier Reef and the magnificent 74 Whitsunday Islands, the Whitsunday region has one of the fastest growing populations in Queensland. Boasting a strong and diverse economy driven by the agriculture, construction, mining and tourism industries; the Whitsunday region is on track to becoming an economic powerhouse in Queensland.

Renowned for its relaxed lifestyle, the region boasts beaches, rainforests and large tracts of national parkland. While the region is rural and coastal in its nature, residents and visitors alike enjoy access to contemporary facilities including museums, art galleries, cafes, hotels, restaurants and entertainment facilities.





D. Population

The Mackay Isaac Whitsunday region has a higher percentage of youth and working aged residents compared to Queensland.

i. Age

Age Report (2016 Census - Place of Usual Residence - People)



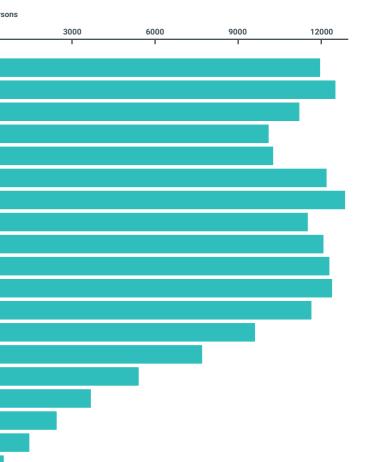
Population by Age

		Mackay Isaac Whitsunday (SA4)					
		zones	0-4 years				
Age	Persons	%	5-9 years				
0-4 years	11,791	6.95%	10-14 years				
5-9 years	12,335	7.27%	15-19 years				
10-14 years	11,053	6.51%	-				
15-19 years	9,962	5.87%	20-24 years				
20-24 years	10,123	5.97%	25-29 years				
25-29 years	12,021	7.08%	30-34 years				
30-34 years	12,678	7.47%	35-39 years				
35-39 years	11,353	6.69%	40-44 years				
40-44 years	11,910	7.02%	45-49 years				
45-49 years	12,121	7.14%	50-54 years				
50-54 years	12,215	7.20%	55-59 years				
55-59 years	11,482	6.77%					
60-64 years	9,477	5.58%	60-64 years				
65-69 years	7,599	4.48%	65-69 years				
70-74 years	5,345	3.15%	70-74 years				
75-79 years	3,645	2.15%	75-79 years				
80-84 years	2,431	1.43%	80-84 years				
85-89 years	1,460	0.86%	85-89 years				
90-94 years	550	0.32%	90-94 years				
95-99 years	125	0.07%	95-99 years				
100 years and over	17	0.01%					
Total	169,693	100.00%	100 years and over				

SOURCE: REMPLAN

The total number of people usually resident in Mackay Isaac Whitsunday (SA4) zones in all Age cohorts on Census Night 2016 was

169,693





ii. % of Qld

Age Report (2016 Census - Place of Usual Residence - People)

iii. Growth and projection rates

Projected population (low series), by local government area, Queensland, 2016 to 2041



Population by Age

	Queenslar	nd (2016)	Macka Whitsund (20	0-4 years	
Age			Persons	%	5-9 years
0-4 years	296,458	6.30%	11,791	6.95%	10-14 years
5-9 years	317,135	6.74%	12,335	7.27%	15-19 years
10-14 years	299,090	6.36%	11,053	6.51%	-
15-19 years	296,289	6.30%	9,962	5.87%	20-24 years
20-24 years	316,864	6.74%	10,123	5.97%	25-29 years
25-29 years	320,750	6.82%	12,021	7.08%	30-34 years
30-34 years	325,935	6.93%	12,678	7.47%	35-39 years
35-39 years	305,216	6.49%	11,353	6.69%	40-44 years
40-44 years	322,905	6.87%	11,910	7.02%	
45-49 years	322,980	6.87%	12,121	7.14%	45-49 years
50-54 years	308,725	6.56%	12,215	7.20%	50-54 years
55-59 years	292,198	6.21%	11,482	6.77%	55-59 years
60-64 years	260,691	5.54%	9,477	5.58%	60-64 years
65-69 years	242,194	5.15%	7,599	4.48%	65-69 years
70-74 years	180,418	3.84%	5,345	3.15%	70-74 years
75-79 years	126,078	2.68%	3,645	2.15%	-
80-84 years	83,736	1.78%	2,431	1.43%	75-79 years
85-89 years	54,550	1.16%	1,460	0.86%	80-84 years
90-94 years	24,271	0.52%	550	0.32%	85-89 years
95-99 years	5,997	0.13%	125	0.07%	90-94 years
100 years and over	712	0.02%	17	0.01%	95-99 years
			169,693	100.00%	100 years and over

	D				
	Persons 0	50000		200000	300000
		I	1	I	I
/ears					
/ears					
/ears					
/ears	•				
/ears					

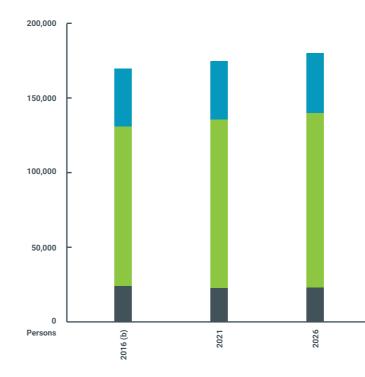
The total number of people usually resident in

Queensland (State) zones in all Age cohorts

4,703,192

on Census Night 2016 was

Å

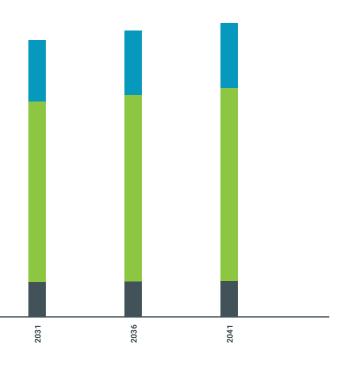


	Isaac (R) LGA
2016 (b)	21,563
2021	20,402
2026	20,579
2031	21,144
2036	21,649
2041	21,446

	Mackay (R) LGA
2016 (b)	117,703
2021	121,902
2026	125,822
2031	129,723
2036	133,644
2041	137,915

	Whitsunday (R) LGA
2016 (b)	34,626
2021	35,237
2026	36,289
2031	37,664
2036	38,628
2041	39,483

SOURCE: REMPLAN





Graph depicts steady gradual growth expectancy on a low-risk scale. In this low scale, the population projection to 2041 is expected to reach



This projection would see a 14% increase in population across the Mackay, Isaac, Whitsunday region over 20 years.

	TOTAL
2016 (b)	173,892
2021	177,541
2026	182,690
2031	188,531
2036	193,921
2041	198,844

SOURCE: QGSO.QLD.GOV.AU

3. Economy

Gross Regional Product (GRP) is one of the primary indicators used to gauge the health of a region's economy. It represents the total dollar value of all goods and services produced over a specific time period. Think of it as the size of the economy.

A. GRP SOURCE: REMPLAN		- MACKAY 2020 Release 1 \$23
	20	onal Product 0 019 819 million
ISAAC (R) 2020 Release 1 \$11,927.587 millio	on	MACK (R) 2020 Rele \$8,946.969 1
Isaac 2019 (R) \$11,466.455 million Isaac 2018 (R) \$10,827.044 million Isaac 2017 (R) \$5,948.381 million		Mackay 201 \$9,132.265 m Mackay 201 \$8,623.017 m Mackay 201 \$7,539.852 m

B. By industry i. Key Industry Output Report

This report shows the gross revenue in prices generated by businesses and organisations in Mackay Isaac Whitsunday (SA4).

Output data represents the gross revenue generated by businesses/organisations in each of the industry sectors in a defined region. Gross revenue is also referred to as total sales or total income.

Mackay Isaac Whitsunday (SA4) represents 5.87% of the \$719.994 billion in output generated in Queensland.

- WHITSUNDAY 812.813 million

Gross Regional Product 2018 \$22,281.447 million



Gross Regional Product 2017 \$15,928.643 million

ase 1 million

9 (R) illion

18 (R) nillion

17 (R) nillion

WHITSUNDAY (R) 2020 Release 1 \$2,972.687 million

Whitsunday 2019 (R) \$3.035.182 million

Whitsunday 2018 (R) \$2,865.929 million

Whitsunday 2017 (R) \$2,460.244 million



The output generated by the Mackay Isaac Whitsunday (SA4) economy is estimated at

\$42.298 billion

ii. All industry (Comparison to Queensland)

All industry sectors in Mackay Isaac Whitsunday (SA4) ranked by output

The mining and METS sector contributed almost half of the Greater Whitsunday region's total outputs for the period and protected its economy, and that of Queensland, during the COVID-19 pandemic. We're proud our industry has kept people working and supporting their communities during these uncertain times. Ian Macfarlane, Chief Executive, Queensland **Resources Council**

0%																				
	Industry Sector	Mining	Manufacturing	Construction	Rental, Hiring & Real 🕼	Transport, Postal & راال Warehousing لي	Agriculture, Forestry &	Accommodation & K	Wholesale Trade	Health Care & Social Assistance	Administrative & _G Support Services	Retail Trade <mark>D</mark> ∎	Professional, Scientific	Education & Training	Electricity, Gas, Water & 🖌 Waste Services 📀	Public Administration & Safety	Financial & Insurance 💑 Services 🕼	Other Services (20)	Information Media & Telecommunications	Arts & Recreation K Services

		Mackay IsaacIsaacWhitsunday (SA4)(R) (2020 Release			ease 1)	Macka (R) (2020 Rel	,	Whitsunday (R) (2020 Release 1)		
Industry Sector		\$m	%	\$m	%	\$m	%	\$m	%	
60	Mining	\$20,391.02	48.2%	\$16,364.33	84.5%	\$2,949.55	17.2%	\$1,113.06	19.1%	
X	Manufacturing	\$3,696.94	8.7%	\$560.48	2.9%	\$2,605.71	15.2%	\$502.59	8.6%	
P	Construction	\$2,872.42	6.8%	\$403.46	2.1%	\$1,846.32	10.8%	\$617.38	10.6%	
	Rental, Hiring & Real Estate Services	\$2,538.46	6%	\$405.54	2.1%	\$1,633.35	9.5%	\$496.60	8.5%	
=€_D	Transport, Postal & Warehousing	\$1,955.84	4.6%	\$199.46	1%	\$1,156.88	6.7%	\$617.36	10.6%	
K)	Agriculture, Forestry & Fishing	\$1,563.89	3.7%	\$323.32	1.7%	\$669.52	3.9%	\$572.99	9.8%	
X	Accommodation & Food Services	\$1,205.58	2.9%	\$163.72	0.8%	\$474.64	2.8%	\$561.25	9.6%	
H	Wholesale Trade	\$992.56	2.3%	\$78.59	0.4%	\$815.83	4.8%	\$88.56	1.5%	
÷	Health Care & Social Assistance	\$947.29	2.2%	\$61.6	0.3%	\$744.45	4.3%	\$144.78	2.5%	
8	Administrative & Support Services	\$856.55	2%	\$208.99	1.1%	\$424.97	2.5%	\$226.83	3.9%	
<u>ھ</u> ھ	Retail Trade	\$855.52	2%	\$60.37	0.3%	\$613.14	3.6%	\$179.54	3.1%	
1	Professional, Scientific & Technical Services	\$778.31	1.8%	\$64.32	0.3%	\$596.27	3.5%	\$126	2.2%	
୍ବ	Education & Training	\$777.63	1.8%	\$112.74	0.6%	\$535.11	3.1%	\$129.66	2.2%	
40	Electricity, Gas, Water & Waste Services	\$664.43	1.6%	\$121.59	0.6%	\$459.43	2.7%	\$90.08	1.5%	
\odot	Public Administration & Safety	\$662.05	1.6%	\$92.99	0.5%	\$458.02	2.7%	\$110.26	1.9%	
礅	Financial & Insurance Services	\$618.73	1.5%	\$29.43	0.2%	\$505.57	2.9%	\$102.09	1.8%	
63	Other Services	\$571.77	1.4%	\$70.08	0.4%	\$423.17	2.5%	\$79.06	1.4%	
Q	Information Media & Telecommunications	\$232.44	0.5%	\$25.42	0.1%	\$175.06	1%	\$40.36	0.7%	
X	Arts & Recreation Services	\$117.06	0.3%	\$9.91	0.1%	\$77.49	0.5%	\$27.75	0.5%	
	Total	\$42,298.46		\$19,356.35		\$17,164.47		\$5,826.18		

SOURCE: REMPLAN (2020 Release 1)

90%

80%

70%

60%

50%

40%

30%

20%

10%

°% [_									The	e total o	output e	estimat	e for Qı	ueensla	and (Sta	nte) is		
0% -										\$	57	19	. 9	9	4	bi	11	io	n
0% -					1		fo efi	rmatio	n of th n colla	e MIV borati	V Agri ively g	busino prowin	ess Fu g the	tures region	Allian Is' agr	unday ice Pro icultu:	oject fo ral caj	ocusin pabilit	ig ies.
0% -			l				to St	the reg ephe	gion, s n Sm	pecifi ith, F	cally t Regio	o supj nal D	port ag irect	gtech : or - C	skills Centr	by attr develo al Re nd Fi	opmen gion,	it.	stm
0%	Ш	I	h	h	h	a.	h	h.	i.	i.	i.	Ŀ.		i.	ι.	Ŀ,		i.	
Industry Sector	Mining	Manufacturing	Construction	Rental, Hiring & Real 📫	Transport, Postal & م ^{اال} Warehousing ک	Agriculture, Forestry & K	Accommodation & K	Wholesale Trade	Health Care & Social	Administrative & $\partial \mathbb{O}$ Support Services	Retail Trade D	Professional, Scientific	Education & Training	Electricity, Gas, Water & 🛥 Waste Services O	Public Administration 🔇 & Safety	Financial & Insurance 2ଲି Services 2ଲି	Other Services နို့တို	Information Media &	Arts & Recreation
											nd (Sta elease 1	te)		ш		(ay Isaa 4) (202			
Industr	ry Sector														\$m			%	
(00)	Mining							\$6	2,345.3	33		8.7%		\$:	20,391	.02		48.2%	0
X	Manufa	cturin	g					\$	103,15	5		14.3%		\$	3,696.	94		8.7%	
7	Constru	ction						\$94,814.86 13.2%			\$	82,872.	42		6.8%				
습	Rental, H	Hiring	& Rea	l Estate	e Servic	es		\$71,121.68 9.9%			\$2,538.46			6%					
ŧ.,	Transpo	rt, Po	stal &	Wareho	ousing			\$40,904.07 5.7%			\$1,955.84		4.6%						
\bowtie	Agricult	ure, F	orestry	y & Fish	ing	\$20,916.7 2.9%			\$1,563.89 3.			3.7%							
×	Accomn	nodat	ation & Food Services \$23,494.66 3.3%				\$	61,205.	58		2.9%								
	Wholesa	ale Tra	ade		\$23,370.59 3.2%				\$992.56 2.3%										
÷	Health C	Care 8	& Socia	al Assis	tance			\$3	6,251.3	39		5%			\$947.2	9		2.2%	
0	Adminis	trativ	e & Su	ipport S	ervices	;		\$2	1,762.0)5		3%			\$856.5	5		2%	
Å	Retail Tr	ade						\$2	4,841.3	33		3.5%		\$855.52			2%		
\$	Professi	ional,	Scient	tific & T	echnica	al Servi	ces	\$3	7,931.7	78		5.3%		\$778.31			1.8%		
\bigcirc	Educatio	on & T	Frainin	g				\$2	9,049.4	11		4%			\$777.6	3		1.8%	
80	Electrici	Electricity, Gas, Water & Waste Services			\$2	2,759.1	2	3.2%			\$664.43		1.6%						
$\overline{\heartsuit}$	Public A	Public Administration & Safety			\$3	4,158.8	58.88 4.7%			\$662.05		5		1.6%					
\$\$	Financia	Financial & Insurance Services			\$	37,650.	2	5.2%			\$618.73		3		1.5%				
ŝ	Other Se	Other Services			\$1	2,273.2	23	1.7%						\$571.7	7		1.4%		
Ø	Informat	Information Media & Telecommunications			\$1	5,753.7	72	2.2%		\$232.44		4		0.5%					
×	Arts & R	Arts & Recreation Services			\$	7,439.1	3	1%					0.3%						
-	1																		





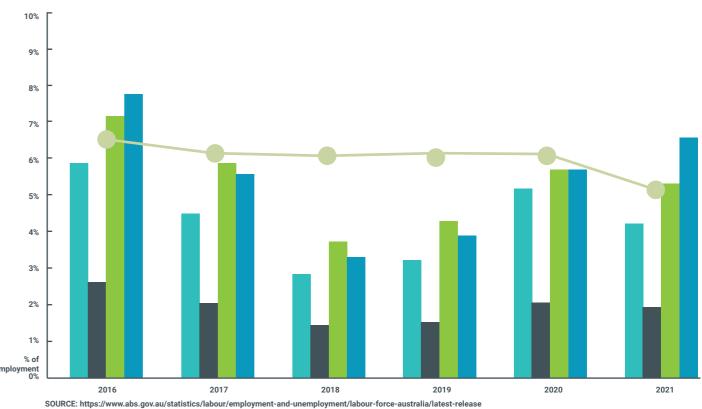
A. Employment

i. Unemployment rate

LGA Unemployment Rate MIW - QLD

Local Government Area (LGA)	2016	2017	2018	2019	2020	2021
Mackay Isaac Whitsunday	6.0%	4.6%	2.9%	3.3%	5.3%	4.3%
Isaac (R)	2.7%	2.1%	1.5%	1.6%	2.1%	2.0%
Mackay (R)	7.3%	6.0%	3.8%	4.4%	5.8%	5.4%
Whitsunday (R)	7.9%	5.7%	3.4%	4.0%	5.8%	6.7%
Queensland	6.5%	6.2%	6.1%	6.1%	6.1%	5.1%

SOURCE: https://www.abs.gov.au/statistics/labour/employment-and-unemployment/labour-force-australia/latest-release



ii. Industry

Employment Report

This report shows the number of employees whose place of work is located within Mackay Isaac Whitsunday region (SA4).

iii. Income

2000m

1500m

1000m

500n

\$m

Sector

Industry Sector

Mining

60

 \bigcirc

P

X

8

Ð

 \odot

æ

쁍

X

\$

÷

Ø

Û

ţ

80

Ø

 \times

Mining

÷

Care & Social Assistance

 \bigcirc

& Training

Health Care & Social Assistance

Administrative & Support Services

Transport, Postal & Warehousing

Accommodation & Food Services

Agriculture, Forestry & Fishing

Financial & Insurance Services

Information Media &

Telecommunications

Arts & Recreation Services

Professional, Scientific & Technical

Rental, Hiring & Real Estate Services

Electricity, Gas, Water & Waste Services

Public Administration & Safety

Education & Training

Construction

Manufacturing

Retail Trade

Services

Other Services

Wholesale Trade

Wages and salaries by industry report

This report shows wages and salaries in prices paid to employees who work in Mackay Isaac Whitsunday (SA4).

**

0

uministrative & (upport Services

÷

port, Postal & d

 \odot

nistration & Safety

Mackay Isaac Whitsunday (SA4)

\$1,864.70

\$554.27

\$497.01

\$468.49

\$451.14

\$429.12

\$429

\$344.97

\$335.47

\$309.43

\$280.78

\$271.39

\$177.97

\$150.63

\$142.91

\$110.94

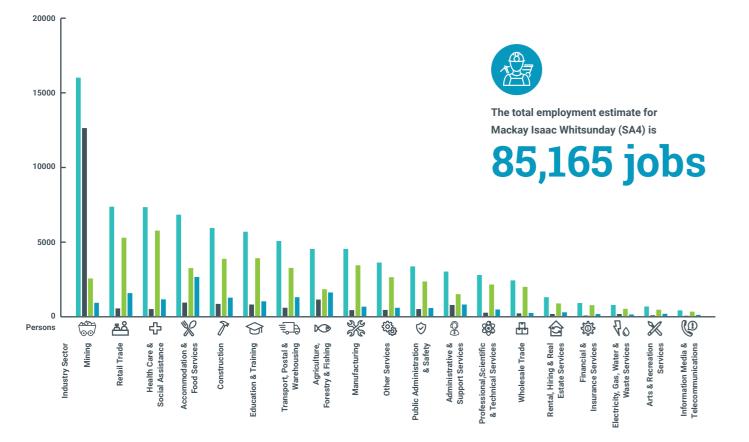
\$78.54

\$37.46

\$26.06

\$6,960.27

Total



		Mackay - Whitsunda		Isaac	(R)	Macka	ıy (R)	Whitsun	day (R)
Industry	Industry Sector		%	Jobs	%	Jobs	%	Jobs	%
00	Mining	16,591	19.5%	13,080	60.9%	2,623	5.5%	924	5.8%
ĀÅ	Retail Trade	7,610	8.9%	537	2.5%	5,454	11.4%	1,597	10.1%
÷	Health Care & Social Assistance	7,576	8.9%	492	2.3%	5,948	12.4%	1,164	7.4%
X	Accommodation & Food Services	7,050	8.3%	947	4.4%	3,337	7.0%	2,727	17.3%
P	Construction	6,135	7.2%	848	4.0%	3,988	8.3%	1,295	8.2%
\bigcirc	Education & Training	5,881	6.9%	806	3.8%	4,038	8.4%	1,035	6.5%
Ē	Transport, Postal & Warehousing	5,235	6.1%	591	2.8%	3,357	7.0%	1,325	8.4%
\sim	Agriculture, Forestry & Fishing	4,672	5.5%	1,160	5.4%	1,873	3.9%	1,646	10.4%
X	Manufacturing	4,669	5.5%	423	2.0%	3,542	7.4%	666	4.2%
¢3	Other Services	3,730	4.4%	440	2.1%	2,715	5.7%	585	3.7%
\Diamond	Public Administration & Safety	3,461	4.1%	488	2.3%	2,407	5.0%	563	3.6%
8	Administrative & Support Services	3,101	3.6%	777	3.6%	1,536	3.2%	808	5.1%
X	Professional, Scientific & Technical Services	2,868	3.4%	237	1.1%	2,199	4.6%	463	2.9%
⊞	Wholesale Trade	2,488	2.9%	197	0.9%	2,045	4.3%	222	1.4%
Û	Rental, Hiring & Real Estate Services	1,316	1.5%	146	0.7%	883	1.8%	277	1.8%
ţ.	Financial & Insurance Services	912	1.1%	39	0.2%	758	1.6%	144	0.9%
80	Electricity, Gas, Water & Waste Services	777	0.9%	158	0.7%	517	1.1%	119	0.8%
\mathbb{X}	Arts & Recreation Services	680	0.8%	62	0.3%	446	0.9%	159	1.0%
Q	Information Media & Telecommunications	413	0.5%	34	0.2%	309	0.6%	86	0.5%
	Total	85,165		21,462		47,975		15,805	



SOURCE: REMPLAN (2020 Release 1)



Retail Trade

26.8%

8%

7.1%

6.7%

6.5%

6.2%

6.2%

5%

4.8%

4.4%

4%

3.9%

2.6%

2.2%

2.1%

1.6%

1.1%

0.5%

0.4%

The total wages and salaries estimate for Mackay Isaac Whitsunday (SA4) is

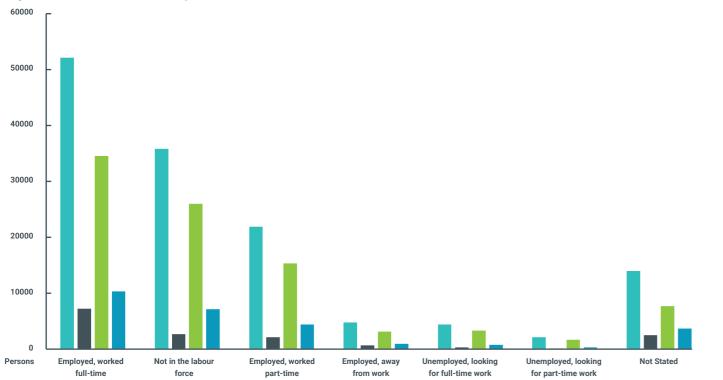




lsaac (R)		Macka (R)	у	Whitsunday (R)			
\$m	%	\$m	%	\$m	%		
\$1,481.41	70.1%	\$280.74	7.6%	\$106.23	9.3%		
\$35.74	1.7%	\$432.84	11.6%	\$87.62	7.7%		
\$70.99	3.4%	\$342.49	9.2%	\$83.38	7.3%		
\$72.77	3.4%	\$303	8.2%	\$91.97	8.1%		
\$50.68	2.4%	\$322.8	8.7%	\$73.34	6.4%		
\$104.01	4.9%	\$212.99	5.7%	\$114.09	10%		
\$51.37	2.4%	\$265.54	7.1%	\$115.34	10.1%		
\$48.51	2.3%	\$239.09	6.4%	\$57	5%		
\$23.67	1.1%	\$240.43	6.5%	\$70.4	6.2%		
\$24.5	1.2%	\$254.33	6.8%	\$27.61	2.4%		
\$37.81	1.8%	\$127.65	3.4%	\$113.8	10%		
\$22.43	1.1%	\$207.69	5.6%	\$44.1	3.9%		
\$21.32	1%	\$131.19	3.5%	\$26.17	2.3%		
\$24.17	1.1%	\$68.3	1.8%	\$57.9	5.1%		
\$17.52	0.8%	\$96.68	2.6%	\$28.21	2.5%		
\$4.42	0.2%	\$92.41	2.5%	\$17.3	1.5%		
\$15.51	0.7%	\$52.6	1.4%	\$11.98	1.1%		
\$4.1	0.2%	\$27.58	0.7%	\$6.9	0.6%		
\$2.29	0.1%	\$17.39	0.5%	\$5.96	0.5%		
\$2,113.22		\$3,715.75		\$1,139.28			

iv. Employment status

By labour force status report



	Mackay Isaac Whitsunday		Isaac	Isaac (R)		Mackay (R)		ay (R)
Labour Force Status	Persons	%	Persons	%	Persons	%	Persons	%
Employed, worked full-time	51,848	38.55%	7,170	45.84%	34,347	37.66%	10,331	37.35%
Not in the labour force	35,639	26.5%	2,640	16.88%	25,860	28.35%	7,139	25.81%
Employed, worked part-time	21,788	16.2%	2,121	13.56%	15,257	16.73%	4,410	15.94%
Employed, away from work	4,756	3.54%	687	4.39%	3,130	3.43%	939	3.39%
Unemployed, looking for full-time work	4,443	3.3%	328	2.1%	3,298	3.62%	817	2.95%
Unemployed, looking for part-time work	2,154	1.6%	185	1.18%	1,662	1.82%	307	1.11%
Not stated	13,880	10.32%	2,512	16.06%	7,650	8.39%	3,718	13.44%
Total	134,508		15,643		91,204		27,661	

This report excludes 35,555 people categorised as "Not applicable". SOURCE: REMPLAN (2020 Release 1)

The total number of people enumerated in Mackay - Isaac - Whitsunday (SA4) zones in all applicable Labour Force Status cohorts on Census Night 2016 was 134,508.

Labour Force Status

This variable records a person's labour force status for the week prior to Census Night. People aged 15 years and over who are neither employed nor unemployed are classified as not in the labour force. This includes people who are retired, pensioners and people engaged solely in home duties. Information about employment type is important for a wide range of social and economic policy and planning purposes. The Census of Population and Housing and the Labour Force Survey (LFS) both measure information about the labour market activity of people aged 15 years and over. The Census provides a five yearly snapshot with social-economic data at a small area level, while the Labour Force Survey is based on a monthly household survey.

This variable is applicable to persons aged 15 years and over. It includes a 'Not applicable' category, which comprises: Persons aged under 15 years.

Labour Force Status corresponds with the ABS Census variable 'LFSP Labour Force Status'

v. Education gualifications

Qualifications (2016 Census - Place of Usual Residence - People)



0 Certificate Level Ba	achelor Degree Level	Advanced Diploma and Diploma Level	5		te Diploma and Inadequately Certificate Level Described		Level of Education Not Stated	
		ckay Isaac hitsunday	Isaa	ac	Mack	ay	Whitsur	iday
Level	Persor	าร %	Persons	%	Persons	%	Persons	%
Certificate Level	35,45	1 46.1%	4,127	43.31%	24,394	47.91%	6,930	42.1%
Bachelor Degree Level	10,83	7 14.09%	1,305	13.69%	7,502	14.73%	2,118	12.87%
Advanced Diploma and Diploma Level	8,686	5 11.29%	796	8.35%	5,772	11.34%	2,030	12.33%
Postgraduate Degree Level	1,608	3 2.09%	171	1.79%	1,145	2.25%	292	1.77%
Graduate Diploma and Gradua Certificate Level	te 1,444	1.88%	144	1.51%	1,042	2.05%	258	1.57%
Inadequately described	725	0.94%	66	0.69%	496	0.97%	163	0.99%
Level of education not stated	18,15	6 23.61%	2,921	30.65%	10,567	20.75%	4,668	28.36%
Total	76,90	7	9,530		50,918		16,459	

This report excludes 92,786 people categorised as "Not applicable". SOURCE: REMPLAN (2020 Release 1)

The total number of people usually resident in Mackay - Isaac - Whitsunday (SA4) zones in all applicable Qualification cohorts on Census Night 2016 was 76,907.

Oualifications

This variable describes the level of a person's highest completed non-school gualification (i.e. educational attainments other than those of pre-primary, primary or secondary education). Qualifications are coded using the Australian Standard Classification of Education (ASCED), 2001. This data provides a resource to investigate the relationship between levels of education and employment outcomes, income and other socioeconomic variables; and as a proxy measure of socioeconomic status*.

This variable is applicable to persons aged 15 years and over who stated a completed qualification. It includes a 'Not applicable' category, which comprises:

- · Persons who have a qualification that is out of scope of this classification
- Persons with no qualification
- · Persons still studying for a first qualification
- Persons aged under 15 years

Qualifications corresponds with the ABS Census variable 'QALLP Non-School Qualification: Level of Education'. SOURCE: REMPLAN (2020 Release 1)

Industry transformation, as a result of technological changes, is accelerating at an unprecedented pace and the Greater Whitsunday Region needs to consider new and innovative ways to ensure that the workforce have the skills and education required to remain competitive into the future. In my role as Research Chair of Automation and Future Work Skills, I am actively promoting collaboration between industry and education providers, to address these challenges.

Prof Pierre Viljoen, Associate Vice President (North Queensland and Hinterland) & Research Chair (Automation and Future Work Skills) - CQUniversity





A. Housing

i. Median house prices

The housing sector is continuing to improve across the region. This strong demand has started to flow across into the construction sector, also contributing to the low regional unemployment figures.

Annual Median Sales Price Houses, Units, Land

Region	Houses (<2400m²)		Units		Land (<2400m ²)		
	Annual Median Sale 1 Yr Change		Annual Median Sale	nual Median Sale 1 Yr Change		1 Yr Change	
Isaac	\$250,000	19%	N/A	N/A	N/A	N/A	
Mackay	\$370,000	4.5%	\$221,000	1.3%	\$180,000	0.6%	
Whitsunday	\$350,000	-2.6%	\$275,000	5.9%	\$162,000	8.3%	

N/A Not available due to insufficient sales numbers; Source: REIQ Queensland Market Monitor December 2020

Mortgage Repayment

This data provides insights into the amount of money spent on monthly mortgage repayments, by loan repayment range and refers only to occupied dwellings being purchased. This provides informative data when combined with income data and then analysed at smaller geographic boundaries to provide powerful insights into areas that may be experiencing mortgage stress*

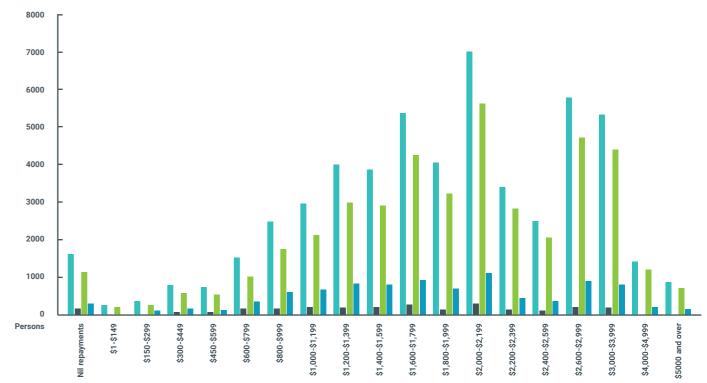
This variable is applicable to occupied private dwellings that are owned with a mortgage (including being purchased under a rent/buy scheme). It includes a 'Not applicable' category, which comprises:

- Occupied private dwellings with Tenure Type (TEND) of owned outright, rented, being occupied rent free, being occupied under a life tenure scheme, other and not stated
- Unoccupied private dwellings
- Non-private dwellings
- · Migratory, off-shore and shipping SA1s

Mortgage Repayment corresponds with the ABS Census variable 'MRERD Mortgage Repayment (monthly) Ranges. SOURCE: REMPLAN (2020 Release 1)

ii. Population by mortgage payments

The total number of people enumerated in Mackay - Isaac - Whitsunday (SA4) zones in all applicable Mortgage Repayment cohorts on Census Night 2016 was 56,168. This excludes 129,539 people categorised as "Not applicable".



	Mackay Whitsunda (201	ay (SA4)	Isaac (R) (Jun 2016)		Macka (Jun 2		Whitsunday (R) (Jun 2016)	
Repayment	Persons	%	Persons	%	Persons	%	Persons	%
Nil repayments	1,575	2.80%	161	5.98%	1,130	2.58%	284	2.92%
\$1-\$149	248	0.44%	5	0.19%	184	0.42%	59	0.61%
\$150-\$299	350	0.62%	30	1.11%	240	0.55%	80	0.82%
\$300-\$449	776	1.38%	65	2.41%	569	1.30%	142	1.46%
\$450-\$599	716	1.27%	67	2.49%	518	1.18%	131	1.35%
\$600-\$799	1,475	2.63%	141	5.24%	1,003	2.29%	331	3.41%
\$800-\$999	2,455	4.37%	167	6.20%	1,711	3.91%	577	5.94%
\$1,000-\$1,199	2,926	5.21%	190	7.06%	2,092	4.78%	644	6.63%
\$1,200-\$1,399	3,954	7.04%	194	7.20%	2,946	6.73%	814	8.37%
\$1,400-\$1,599	3,808	6.78%	191	7.09%	2,851	6.52%	766	7.88%
\$1,600-\$1,799	5,305	9.44%	226	8.39%	4,198	9.59%	881	9.06%
\$1,800-\$1,999	4,021	7.16%	129	4.79%	3,205	7.32%	687	7.07%
\$2,000-\$2,199	6,941	12.36%	274	10.17%	5,568	12.73%	1,099	11.31%
\$2,200-\$2,399	3,351	5.97%	126	4.68%	2,787	6.37%	438	4.51%
\$2,400-\$2,599	2,450	4.36%	82	3.04%	2,021	4.62%	347	3.57%
\$2,600-\$2,999	5,727	10.20%	200	7.43%	4,654	10.64%	873	8.98%
\$3,000-\$3,999	5,273	9.39%	168	6.24%	4,349	9.94%	756	7.78%
\$4,000-\$4,999	1,409	2.51%	48	1.78%	1,197	2.74%	164	1.69%
\$5000 and over	840	1.50%	26	0.97%	675	1.54%	139	1.43%
Sub-Total	53,600	95.43%	2,490	92.46%	41,898	95.76%	9,212	94.77%
Other	2,568	4.57%	203	7.54%	1,857	4.24%	508	5.23%
Total	56,168	100.00%	2,693	100.00%	43,755	100.00%	9,720	100.00%
Not applicable	129,539		27,245		69,108		33,186	

This report excludes 129,539 people categorised as "Not applicable". SOURCE: REMPLAN

SOURCE: REIQ QUEENSLAND MARKET MONITOR JUNE 2019



iii. Rental prices

Demand for house rentals across all local government areas remains strong, which has a flow-on impact to investor property sales.

Rental Market - 3 Bedroom Houses

	DEC-20	DEC-19	Trending
Region	\$/week	\$/week	
Isaac	\$320	\$300	6.7%
Mackay	\$395	\$370	6.8%
Whitsunday	\$380	\$360	5.6%

Rental Market - 2 Bedroom Units

	DEC-20	DEC-19	Trending
Region	\$/week	\$/week	
Isaac	\$225	\$260	-13.5%
Mackay	\$295	\$270	9.3%
Whitsunday	\$300	\$300	0%

SOURCE: REIQ QUEENSLAND MARKET MONITOR DECEMBER 2020



iv. Building approvals

Non-residential approvals were very strong across the region for the 2019-2020 period, with greatest improvement in the Isaac region. The Isaac region also experienced very positive residential approvals. The spike in approvals in the 2017-2018 period were most likely due to impacts of Cyclone Debbie in March 2017.

Building Approvals, by region, by year, by type (\$'m)



SOURCE: REMPLAN

2018-19

2019-20

\$194,316

\$300,742

-40%

55%

\$7,795

\$70,460

	Мас	kay	Whits	unday
6 Change	Approvals \$m	% Change	Approvals \$m	% Change
-30%	\$106,075	-36%	\$51,086	10%
12%	\$79,534	-25%	\$29,006	-43%
171%	\$117,321	48%	\$157,705	444%
-24%	\$142,866	22%	\$180,136	15%
107%	\$151,036	6%	\$73,535	-59%
-48%	\$47,623	-52%	\$18,516	13%
-78%	\$71,214	50%	\$18,984	3%
874%	\$92,426	30%	\$216,450	1040%
-40%	\$92,906	1%	\$93,615	-57%
804%	\$117,281	26%	\$113,001	21%

B. Liveability

i. Connectivity

Passenger numbers by airport

			TOTAL PASSENGERS					
AIRPORTS	LGA	Year	INBOUND	OUTBOUND	TOTAL			
HAMILTON ISLAND	Whitsunday	2020	92,831	95,941	188,772			
MACKAY	Mackay	2020	225,612	225,632	451,244			
MORANBAH	Isaac	2020	24,023	23,434	47,457			
PROSERPINE	Whitsunday	2020	102,413	103,253	205,666			

SOURCE: https://www.bitre.gov.au/publications/ongoing/airport_traffic_data.aspx

COVID-19 impacted passenger numbers significantly in 2020:

- 58% down at Hamilton Island Airport, from 452,546 in 2019 to 188,772 in 2020.
- 46% down at Mackay Airport, from 840,650 in 2019 to 451,244 in 2020.
- 48% at Moranbah Airport, from 109,824 in 2019 to 47,457 in 2020.
- 53% at Proserpine Airport, from 433,414 in 2019 to 205,666 in 2020.

Total throughput by port

Financial Year	2015-2016	2016-2017	2017-2018	2018-2019	2019-2020	Variance	% change
Abbot Point	27,053,965	25,407,736	27,992,820	28,943,291	31,882,050	2,938,759	10.20%
Hay Point	115,768,354	106,454,734	120,439,077	118,317,132	110,862,552	-7,454,580	-6.30%
Mackay	2,829,464	2,906,955	3,007,779	2,910,527	3,177,893	267,366	9.20%

SOURCE: https://www.tmr.qld.gov.au/business-industry/Transport-sectors/Ports/Port-governance/Trade-statistics-for-Queensland-ports






Cairns

	Legend
	Rail
3	Airport
0	Port
	Peak Downs Highway
	Bruce Highway (Highway 1)

ii. Arts, culture and events

The Mackay Isaac Whitsunday region boasts a thriving art, cultural and events scene. The region is diverse and rich, and offers residents and visitors alike a range of sights, activities and opportunities to enjoy.



Isaac

Isaac has a vibrant and active culture which values its arts, history and community. The charm of Isaac is greatly influenced by its art galleries, libraries and museums, and supported by an annual stream of arts and cultural activities.

Every year in October, the region celebrates the Clermont Beef Expo. Celebrations occur each year commemorating Australia Day, Clean up Australia Day, Anzac Day, International Women's Day, NAIDOC Week, Youth Week, Senior's Week and during the Christmas holiday period. Other events such as market days, outdoor movie evenings, fetes, rodeos, race days, and camp drafts, also occur frequently throughout the year.

The region's history is also proudly on show and visits to the Clermont Historical Centre, Nebo Museum, Coalface Art Gallery or Dysart Art Space are well worth the time.

26 Mackay Isaac Whitsunday Regional Economic Profile 2021

Mackay


Some of regional Queensland's best-preserved examples of art deco buildings proudly reside in Mackay. These beautiful buildings sit alongside a collection of public art installations, which pay tribute to Mackay's historical and

The city has a thriving arts scene, including the wildly popular annual Festival of Arts event. The Mackay Artspace precinct, is the epicentre for many of the city's cultural activities, including performances from local and renowned national and international artists, eisteddfods and touring exhibitions.

Restaurants, bars, live entertainment and of course, cafes (who can survive without coffee) have blossomed across all areas of the city and the main city centre intersection is home to fun night spots for the young and the young-at-heart.







iii. Education; schools and tertiary

The Mackay Isaac Whitsunday region has a well developed education sector and includes a good range of quality educational facilities, ranging from day care facilities to tertiary education campuses, including CQ University and James Cook University and vocational pathway institutions including the Mackay Engineering College.

	Schools	Tertiary Institutions (campus')
Isaac	17	
Mackay	43	2
Whitsunday	13	
Total	73	2

https://schoolsdirectory.eq.edu.au/AdvancedSearch

Whitsunday

The Whitsunday region's four town centres are diverse and provide unique opportunities in the art, culture and events spheres. If you can drag yourself away from enjoying some of the best outdoor leisure activities in Australia, then you'll be sure to enjoy a huge range of cultural pursuits. Airlie Beach is a colourful, cosmopolitan and inviting holiday town. It has developed into a busy retail and major tourism and hospitality hub and provides a gateway to the Whitsunday Islands and Great Barrier Reef. Every year, a range of events including Airlie Beach Race Week and music festivals entertains locals and visitors alike. Bowen surprises visitors with its beautiful buildings and quality lifestyle features, including eight Tidy Town Award-winning beautiful beaches, parkland and social infrastructure. Make sure you check out its unique public art murals. Collinsville, situated in the region's west, is passionate about its heritage and a visit to the Coalface Museum is well worth it. Proserpine has a lively retail scene and houses the area's main entertainment centre. The main street's well preserved art deco shop architecture is a reminder of how life used to be.

iv. Health services; hospitals

The Mackay Isaac Whitsunday region has 16 hospitals and community health facilities. However, the bulk of public health services are delivered by the Mackay Hospital and Health Service (MHHS), which provides an integrated approach to service delivery and offers an extensive range of specialist services delivered by resident and visiting medical specialists. This facility supports service delivery to hospitals in Bowen, Clermont, Collinsville, Dysart, Glenden, Middlemount, Moranbah, Proserpine and Sarina.

- In addition, there are three private hospitals in the region:
 The Mackay Rehabilitation Hospital (rehabilitation and pain management facility);
- The Mackay Specialist Day Hospital;
- The Mater Misericordiae Hospital and Day Unit.

	Hospital and Community Health Centres
Isaac	4
Mackay	7
Whitsunday	5
Total	16

SOURCE: GW3 MIW Future Employment Study conducted by @2020 KPMG and https://www.mackay. health.qld.gov.au/

v. Nature



Mackay offers an enviable lifestyle, including a combination of fresh air, ambient temperatures and stunning natural attractions.

Mackay

The region's 66,484 square kilometres encompass a diverse natural environment, which includes a picturesque blue-water river, 31 secluded beaches, a seaside marina and pristine rainforest hinterland. In addition to spectacular scenery, the Mackay region has some of the most amazing nature experiences in Australia, ranging from wallabies on the beach at beautiful Cape Hillsborough National Park, to spying a platypus in the Pioneer Valley. Mackay is a nature lover's dream location. The Mackay region's tropical warm summers and mild, sunny winters, make its climate one of the best in the world. Average daily temperatures range from just over 22°c in the winter months of June to August and up to 30°c during the summer months from December to February. Mackay experiences on average, approximately 261 days of sunshine a year.

Isaac

The Isaac coast reveals quaint beach communities nestled along one of the last remaining relatively undeveloped, yet accessible stretches of shoreline on the east coast. Dugong sanctuaries, remote turtle nesting grounds and uninhabited islands, offer a unique opportunity to get back to nature and re-energise the mind. The Mining Trail will introduce you to wide, beautiful landscapes, historic towns, vibrant mining communities and impressive manmade works. Follow the Great Inland Way, where golden sunflowers line the road, while majestic mountains and lava plugs in National Parks, form spectacular backdrops on the horizon. The Isaac region covers 58,862 square kilometres of fertile plains, rich soils, beaches and coal mines in the mineral rich Bowen Basin. The best time to explore Isaac is during the cooler months of May to October.



The Whitsunday region lays claim to the 74 Whitsunday Islands and is a world renowned tourism destination.

Whitsunday

Most of the Whitsunday Islands are beautiful, tropical deserted islands with Hamilton, Hayman, Daydream, Long, and South Molle Island offering a variety of resort accommodation, with access to the Great Barrier Reef and fringing coral reefs. Much of the region's natural environment is protected, with approximately 50% of the Whitsundays being National Park. There are several National Park walks to explore on the mainland of the Whitsunday region and all offer a variety of flora and fauna to discover, most with stunning views of the ocean and islands or hinterland. The Whitsundays enjoys a tropical climate of hot summers, warm winters and bright spring and autumn days. Average daily temperatures range from just over 23°c in the winter months of June and July and up to 30.5°c in January during the height of summer.



Issac is a region unique in charm and character and is a growing attraction for visitors keen to explore the road less travelled on their journeys.

6. Economic Enablers

The Mackay Isaac Whitsunday region is ideally located in the strategic heart of Northern Australia, a key focus area for policy from the Commonwealth Government. Our unique location means that the region has a thriving and diverse export market in resources, energy, agriculture and tourism, all future key industries which underpin Australia's income. The Port of Hay Point (110.8 million tonnes) had the second greatest total throughput of ports in Queensland 2019-2020 (coal), the Ports of Gladstone and Hay Point account for 65 per cent of Queensland's total trade throughput in 2019-20.

B. Natural Assets

A. Location

Undoubtedly one of Australia's biggest natural assets, the Great Barrier Reef, is located squarely off the coast of the Mackay Isaac Whitsunday region, attracting significant tourism to the region. In addition to the Great Barrier Reef and Whitsunday Islands, the region is home to many magnificent national parks and natural waterways, plus hundreds of kilometres of untouched coastline. The entire Mackay Isaac Whitsunday region has an abundant supply of water, due in part to our enviable location in the tropics, significant annual rainfall and also through a mature network of dams, weirs, bores and channels. The Bowen Basin in the west of the region boasts Australia's largest metallurgical coal reserves, which are exported across the globe.

C. Infrastructure

The Mackay Isaac Whitsunday region boasts a modern, connected infrastructure network. The region actively collaborates to pursue funding for enabling infrastructure to support the regional economy and improve liveability for residents and community.



Roads

The regional road network is critical to the economic Rail development of the Mackay Isaac Whitsunday region The rail network is particularly critical to the economy as it facilitates the transport of export goods to market of the Mackay Isaac Whitsunday region. It serves the and enables the movement of critical materials and agriculture, resources and tourism industry sectors technology across the region (fuel; mining equipment but also plays a significant role in containerised freight etc). The road network is also a vital connector for transport. Aurizon's Central Queensland Coal Network is growth in the tourism sector. The region is supported one of the world's largest and most complex rail supply by a number of national roads, including the Bruce chains, and connects domestic coal users to the export Highway and the Peak Downs Highway, as well as an terminals at Abbot Point, Dalrymple Bay and Hay Point. extensive network of strategic state and district roads. There has been significant investment in the region's Air road network over the past decade to support growth in the resources sector and to enhance 'port to pit' The region is home to three regional airports servicing connectivity. The \$473 million Mackay Ring Road Stage more than 1.3 million passengers annually. Mackay 1 opened in September 2020. This 11.3km ring route Airport, Moranbah Airport and Whitsunday Coast connects the Bruce Highway south of Mackay (Paget Airport in Proserpine are serviced by major airlines with industrial estate and mining services hub) to the Bruce convenient destinations and connections. Agribusiness Highway north of Mackay. This ring road increases has opportunities in air freight for high value agri-food freight efficiencies, and removes heavy vehicles from product in the future. Mackay has also been announced residential streets. It will also enable connection as the location for the second Qantas Group Flight to the \$150 million Bowen Basin Service Link Road Training Academy with a construction date to be (Walkerston Bypass). announced once the COVID-19 situation stabilises.

Ports

The region is home to a number of major ports including coal ports at both Hay Point in the south of the region and Abbot Point in the north. The Port of Mackay is vital for fuel distribution into resource areas as well as agricultural exports. Over the next 20 years, the Queensland coal industry will be increasing production to around 340 million tonnes per year with Abbot Point meeting a large portion of the required port capacity.

D. Innovation & Technology


The Resources Centre of Excellence opened in Mackay in July 2020. This centre, complete with 300m of underground mining simulation and a range of training facilities and research laboratories, will further our region's expertise in the Mining and METS sector as well as create opportunities for cross-sector collaboration.

In July 2020 GW3 launched the Transformation Region online platform to showcase the region being at the forefront of adopting Fourth Industrial Revolution (4IR) technologies. This platform demystifies 4IR and showcases local business innovating and embracing technology enabled change.

Innovation is occurring at an accelerating rate across our region, fuelled by technology and a supportive innovation ecosystem. Continuing to advocate for regional programs that support this ecosystem will have a big impact on the success of our region for years to come.

E. Liveability

The Mackay Isaac Whitsunday region offers an enviable lifestyle: fresh air; stunning natural attractions and a thriving cultural scene. The regional infrastructure is robust and the economy stable. The workforce of Mackay Isaac Whitsunday is almost fully employed, suggesting that jobs are plentiful. This fact, coupled with the region's lifestyle attributes, makes inter-region migration an important factor to achieve ongoing economic growth.



7 Regional Economic Drivers

A. Resources

The region's proximity to the Galilee, Bowen and Surat The Mackay Isaac Whitsunday region offers an Basins make it one of Queensland's largest areas of abundance of natural attractions including national coal, energy and gas production. The region's mining parks, gorges, the Great Barrier Reef, numerous tropical and resource activity includes underground and openislands and beaches. The region also boasts strong cut thermal and metallurgical coal, minerals and coal opportunities in the adventure, heritage, ecotourism, grey seam gas (CSG). The dominant minerals commodity is nomad and agritourism space. coal and comes from the Bowen Basin and Galilee Basin The Mackay region continues to grow a strong reputation regions. Into the future, there is growing interest in the as a fast emerging tourism destination with an extensive region's capacity to process critical minerals and extend the region's exports in this area. nature based offering. Nature has been established

B. METS

The region is home to one of Australia's most advanced Mining Equipment, Technology and Services (METS) sectors. This sector focuses on innovation, precision and highly technical skills which have a global focus and a myriad of export opportunities.

C. Agriculture

The Mackay Isaac Whitsunday region has the capability to competitively produce some of the world's most energy dense and productive feedstocks, such as sugar cane, eucalypts and algae, to fuel the emerging Biofutures sector. In recent years, global interest in reducing waste, creating circular economy opportunities and producing biofuels is increasing at an incredible rate. The biofutures conversation is increasingly turning to bio-foods and the use of synthetic biology.

Queensland is positioned to create a multi-billion-dollar coastal activities (particularly fishing). bio-manufacturing industry that meets the growing market demand for synthetic biology derived food products and become a leading supplier globally. The **E.** Construction Queensland government has identified that Mackay Isaac The construction sector is a fundamental component Whitsunday (MIW) region is ideally suited to advancing in building the infrastructure of an economy and the Queensland biofutures sector and has invested community. In the Mackay and Whitsunday region, more than \$1 million to support investment attraction of this activity has mainly focused on residential and international bio manufacturing companies to the region. commercial construction. However, engineering The benefits to Queensland and the MIW region from this construction such as enabling transport infrastructure investment include diversified business opportunities, such as roads, rail and port also plays a significant role potential new income streams for producers and job across all three government areas. The Isaac region creation. Biofutures and in particular, bio-foods has boasts a large number of mining construction projects strong global demand and export potential to the Asian and this will be an ongoing integral component of the market is significant. regional economy.



D. Tourism

as the region's core hero experience and, as a result, locations such as the Eungella and Cape Hillsborough National Parks have gained strong national and international exposure - particularly around the themes of the platypus and the Sunrise Wallaby Experience.

The Isaac region has a mix of authentic inland and coastal experiences. The inland towns of Moranbah and Clermont have rich cultural and heritage stories to share, and Clairview provides a stunning coastal scene ideal for fishing and crabbing - home to a Dugong Sanctuary and close to the St Lawrence Wetlands.

The Whitsundays is truly a world class destination and is recognised as a key marine and coastal playground for both the region and Queensland. The Whitsunday region offers numerous unspoilt and reef fringed islands to explore; great sailing; a place to unwind and party; luxury resorts and a romance destination. Not to mention its growing popularity as a winter escape for grey nomads from the south who flock to fill caravan parks and enjoy

8. The Future

The Mackay Isaac Whitsunday region is evolving – and transforming before our eyes. The traditional industry sectors of agriculture, mining and METS are evolving towards a new economy and our region's businesses and industries are embracing technology at a rate never seen before.

The region is committed to building on the strengths that have underpinned our past success, to position us for greater prosperity. Examples include critical minerals processing, future foods processing, and low orbit satellite launch capabilities – all new industries to the region that leverage the region's strong METS capabilities, existing infrastructure, existing outputs and skills sets, and unique location.

GW3's strategic focus in the coming years will be driving activity in the key enablers that underpins economic prosperity and diversification. These key enablers include:

1.	Education Skills and Training
2.	Infrastructure Development (roads, ports, air, rail, digital)
3.	
4.	Energy and Power
5.	Water
6.	Policy and Influence
7.	
The	a anablaza nyawida tha

These enablers provide the foundations for growth in all identified priority sectors: Agriculture and Aquaculture; Mining and METS; Biofutures and Tourism.

ist greater in name, it's greater in nature.



Greater Whitsunday – a major regional economic powerhouse.

Po Box 1076 Mackay Qld 4740

Suite 10a, Level 1, 224 Victoria Street, Mackay Qld 4740

www.greaterwhitsundayalliance.com.au



DISCLAIMER: The data produced in the Greater Whitsunday Alliance Regional Economic Profile Report is based on the most recent and accurate information available at the time of publication. No responsibility is accepted for any inadvertent errors.

COPYRIGHT: The concepts and information contained in this document are the property of Greater Whitsunday Alliance. Use or copying of this document in whole or in part without written permission by Greater Whitsunday Alliance constitutes and infringement of copyright.