National Park Service
U.S. Department of the Interior

Golden Gate National Recreation Area





# Midcoast Parks Forum



April 22, 2015
Christine FitzGerald, GGNRA San Mateo Coordinator

### Overview

- What we've been up to...
  - Trails/Maintenance
  - Resource Management
  - Stewardship
  - Planning
- Where we're headed...
  - Rancho Unit Management Plan


### TRAILS / Drainage improvements

San Vicente Trail, Moss Beach



## TRAILS / Filling gullies


Alta Vista Trail, Montara





### TRAILS / Brushing

French Trail, El Granada





## TRAILS / Installing vehicle barriers



### **TRAILS**

- Completed mowing
- Preparing for summer SCA crew
- Preparing for National Trails Day 6/6/15



## RESOURCES / Wildlife monitoring



## RESOURCES / Removing invasive plants





## RESOURCES / Planting native grasses



## RESOURCES / Lichen studies





### RESOURCES

- Mapping vegetation
- Monitoring CRLF & San Bruno elfin butterfly
- Leading hikes (Bay Nature, CGF)




#### **STEWARDSHIP**

- Hired new community programs manager, expanded scope to Rancho
- Monthly drop-in volunteer days FIRST SATURDAYS
- Meeting with HEAL project to develop partnership/ summer camps
- Preparing for mini bioblitz



### PLANNING / Long-range planning & leadership





New General Superintendent Chris Lehnertz

GMP Record of Decision Signed

### PLANNING / Regional coordination


- Applying for OHV grant to address illegal motorcycle and vehicle use
- Coordinate with SFPUC for connections to Rancho via Peninsula watershed
- Portola trail planning





Portola route through Rancho

### PLANNING / Parking Demand Study



### SAN MATEO COUNTY COASTSIDE ACCESS STUDY

**Final Report** 









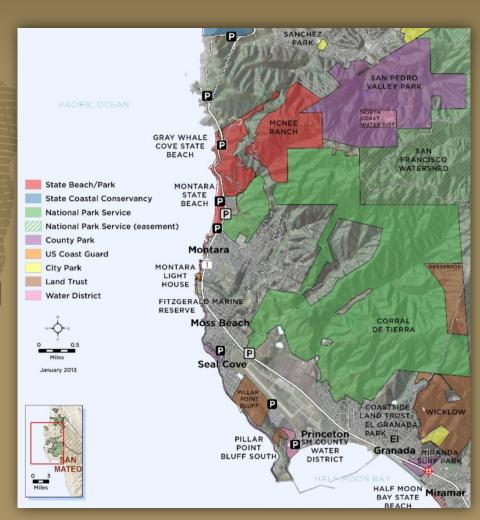
#### **PURPOSE**

- Further Hwy 1 Safety & MobilityStudy recommendations
- Evaluate parking demand for coastside destinations
- Inform GGNRA Rancho trailhead planning
- Consider opportunities to enhance access and minimize congestion

### PLANNING / Parking Demand Study

#### SCOPE

- Review relevant studies
- Data collection
- Visitor & parking demand forecasts – 2030 & 2040
- Issues & Opportunities



#### SAN MATEO COUNTY COASTSIDE ACCESS STUDY | FINAL REPORT

Table 3-11 Parking Demand Forecasts Summary

				2030 Forecast						2040 Forecast					
Parking Area	Formal Parking Capacity	Max Observed Parking Occupancy	Max Parking Occupancy Rate	Increase in Parking Demand by 2030		Total Forecast Parking Demand		Excess Demand for Formal Parking		Increase in Parking Demand by 2040		Total Forecast Parking Demand		Excess Demand for Formal Parking	
				Low	High	Low	High	Low	High	Low	High	Low	High	Low	High
Study Area Public Lands Total	396	423	107%	12%	62%	473	686	77	290	19%	126%	504	956	108	560
Devil's Slide	39	48	123%	16%	130%	55	110	16	71	27%	300%	61	192	22	153
Gray Whale Cove	107	88	82%	15%	128%	101	200	(6)	93	24%	259%	109	316	2	209
Montara State Beach and McNee Ranch	113	155	137%	15%	31%	178	203	65	90	24%	52%	192	236	79	123
Point Montara Light Station	25	12	48%	15%	146%	14	29	(11)	4	24%	305%	15	49	(10)	24
Fitzgerald Marine Reserve/Pillar Point Bluff	89	101	113%	2%	2%	103	103	14	14	2%	2%	103	103	14	14
Rancho Corral De Tierra	0	13	NA	15%	105%	15	27	15	27	24%	206%	16	40	16	40
Quarry+Wicklow +Mirada Surf	23	6	26%	13%	108%	7	12	(16)	(11)	22%	228%	7	20	(16)	(3)

Source: Nelson Nygaard

### PLANNING / Parking Demand Study

#### **NEXT STEPS**

- Collect additional data at key sites in 2015
- Monitor changes in use
- Enhance alternative modes
- Evaluate shared parking options
- Consider new parking as part of Rancho Plan

## Where we're headed...

- National Trails Day 6/6
- Centennial Planning
- Rancho Unit Management Plan



## Rancho Unit Management Plan

What will be included in the Plan?



- TrailsRemoving old, adding new
- Amenities Restrooms, parking, benches, trash, signage
- ResourcesVegetation management
- EquestrianOperations in leased areas
- Maintenance Long-term sustainability

## Rancho Unit Management Plan

DRAFT schedule (subject to change)

Establish IDT

Fall 2014

Data Collection

Spring 2015

Internal Scoping

Summer 2015

Public Scoping

Fall/Winter 2015-16

BO, Agency input

2017-18

EA / FONSI completed

2018-19

## Rancho Unit Management Plan

#### What's next?

- Walks & talks
- Monthly volunteer days
- Evening neighborhood get-togethers
- Meetings with stakeholders & agencies
- Initiate Mind Mixer



#### Golden Gate National Recreation Area

Christine FitzGerald 415-561-4745 cfitzgerald@nps.gov





National Park Service
U.S. Department of the Interior