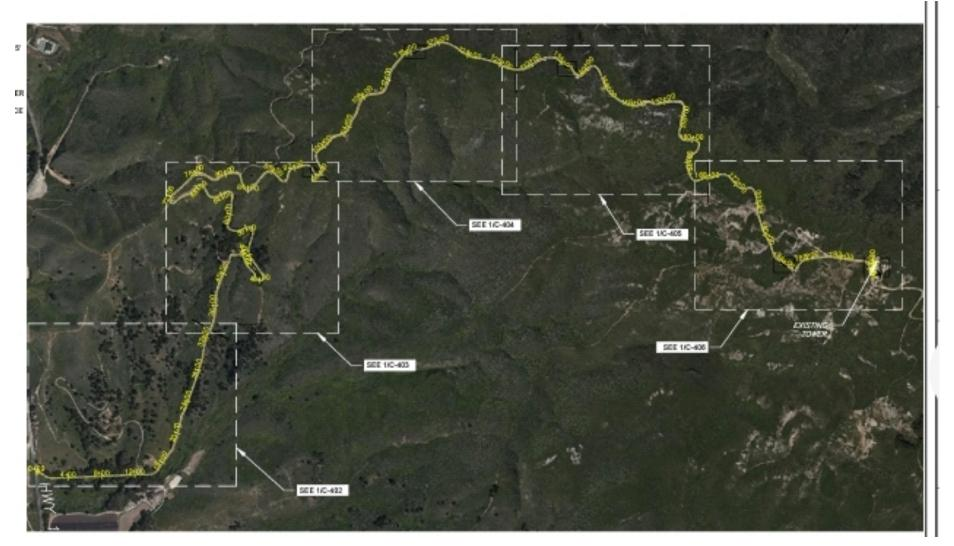
Mitigated Negative Declaration

PLN2017-00135 (AT&T), PLN2006-00075 (Metro PCS) 3501 Whiting Ridge Rd. Montara, California




Widening 3.7 miles of Access Road 5 new turnouts/turnarounds





After-the-fact permit for Towers

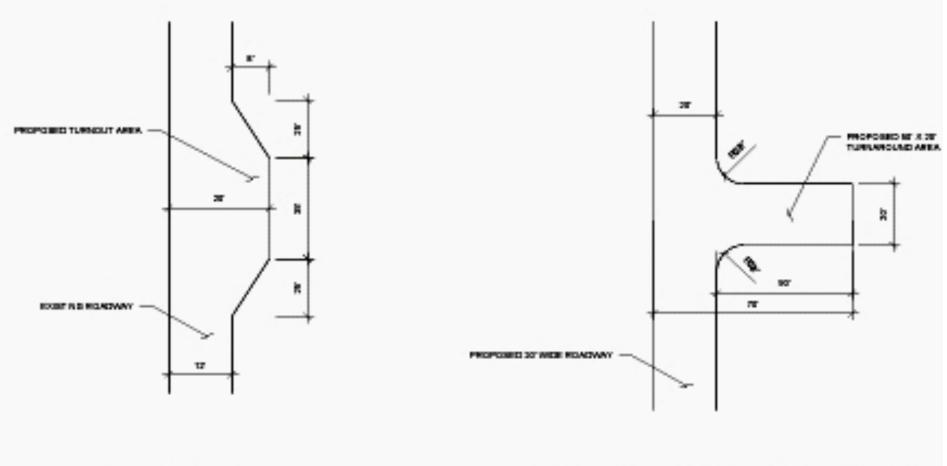
Montara Mountain Peak



Widen to 12-15 feet 2-7 feet of vegetation clearing



Turnouts & Hammerhead Turnaround



2 TURNOUT AREA

3 ALTERNATIVE TO 120' HAMMERHEAD TURNAROUND

Why needed when there already are 5+ utility clearings?

Many clearings created by previous utility maintenance work have the same dimensions of the new emergency vehicle turnouts.



Station 138+00 also has an existing utility road that was used by bucket trucks as a hammerhead turnaround.



Impacts to Rare Manzanitas, Endangered Butterfly Host Plants & Sensitive Northern Maritime Chaparral

Minimization Measures

- Fire Prevention for high fire danger area
- Environmental Training for all workers
- Nesting Bird Surveys prior to construction
- Rare Plant Surveys for avoidance
- Butterfly Host Plant Surveys for avoidance
- Invasive Plant Minimization
- Post-construction Invasive Plant Monitoring

MND Corrections

- Aesthetics 1.g.
 Should be marked <u>SIGNIFICANT</u> as grading and new turnouts will visually intrude into an area having natural scenic qualities.
- Biological Resources 4.a.

 Discuss impacts to rare manzanitas and butterfly host plants
- Biological Resources 4.d.

 Discuss impacts from grading and vegetation removal to nesting birds





The construction of new turnouts/turnarounds and grading (widening) will remove 40,000+ square feet of native coastal scrub

This is NOT described in the MND