



## Midpen Mission



"To acquire a regional greenbelt of open space land in perpetuity, protect and restore the natural environment, and provide opportunities for ecologically sensitive public enjoyment and education."



## Midpen Jurisdiction and Open Space Preserves





## About Midpen Open Space

- Public agency, created in 1972 by a grassroots voter initiative
- Elected board: seven directors
- Funded primarily through property tax
- \* 26 preserves in Santa Clara, San Mateo and Santa Cruz counties
- Preserved nearly 65,000 acres, built/maintain 240+ miles of trails
- Preserves are free and open to the public
- Main office in Los Altos + field offices
- 180 employees, 600 volunteers










## Free Open Space Activities

- 240 miles of open space hiking trails
- # 16 preserves with mountain bike trails
- # II preserve are dog-friendly (I off-leash area)
- Black Mountain Backpack Camp
- Free docent-led hikes
- Geocaching challenge
- Volunteer opportunities
- Equestrian trails











## Volunteer Programs



- Preserve Partner
- Trail Patrol Volunteer
- Nature Center Host
- Outdoor Activity Docent
- Outdoor Education Leader







## Outdoor Education Areas

#### Daniels Nature Center

- Skyline Ridge Preserve
- Learn about pond habitats
- Explore Alpine Pond
- Open on weekends, spring-fall

#### Deer Hollow Farm

- Rancho San Antonio Preserve
- Working historic farm
- Goats, chickens, pigs & more








# Background - Midpen Partnership on the Coast

- Local concerns about agriculture, open space protection
- Coastal advisory vote supporting Midpen extension into the coast
- 2003 Coastal Service Plan adopted; LAFCo approval in 2004
- Began purchasing lands with Driscoll Ranch as an early acquisition; has remained in active grazing since 2006 purchase





## Coastside Protection Area





## Coastside Mission

"To acquire and preserve in perpetuity open space land <u>and</u> <u>agricultural land of regional significance</u>, protect and restore the natural environment, <u>preserve rural character</u>, encourage <u>viable agricultural use of land resources</u>, and provide opportunities for ecologically sensitive public enjoyment and education."





# Purisima Creek Redwoods Open Space Preserve





# La Honda Creek Open Space Preserve





# Mindego Hill Trail in Russian Ridge Preserve





# 2012 Vision Plan & 2014 Measure AA Bond

- Vision Plan: informed by science, guided by public input;54 priority actions
- \* Top 25 Priority Actions → Measure AA Expenditure Plan
- Voters approve Measure AA in 2014 (67.96%);\$300M General Obligation Bond



## Celebrating 5 Years of Measure AA Accomplishments

### \$16 Million of Measure AA Coastside Investments to Date

- Preservation of scenic and agricultural coastal lands
- Restoration of watersheds and native habitat for improved water quality and ecological health
- Opening of new coastal properties to public use with new public access facilities
- Installation and major repairs to grazing/ag infrastructure









# Measure AA Funding - Coastside

Measure AA in the Coastside Protection Area	MAA Allocation
MAA I - Miramontes Ridge: Gateway to the Coast Public Access, Stream Restoration, and Agricultural Enhancement	\$27,774,000
MAA 3 - Purisima Creek Redwoods: Purisima-to-the Sea Trail, Watershed Protection, and Conservation Grazing	\$7,608,000
MAA 7 - La Honda Creek: Driscoll Ranch Public Access, Endangered Wildlife Protectionand Conservation Grazing	\$14,825,000
MAA 8 - La Honda Creek/Russian Ridge: Preservation of Upper San Gregorio Watershed and Ridge Trail Completion	\$15,347,000
MAA 9 - Russian Ridge: Public Recreation, Grazing, and Wildlife Protection	\$5,560,000
MAA 13 - Cloverdale Ranch: Wildlife Protection, Grazing and Trail Connections	\$15,712,000
MAA 14 - Regional: Trail Connections and Campgrounds	\$3,966,000
MAA 15 - Regional: Redwood Protection and Salmon Fishery Conservation	\$50,728,000
Total	\$141,520,000



# Measure AA Coastside Accomplishments to Date





# More than 1,360 ac of Protected Open Space/Ag Land





## Watershed and Habitat Restoration Work

#### Failing pond Pond reconstruction Repaired pond **Pond Restoration** Provides successful breeding habitat for California Red-legged Frog, and maintains grazing infrastructure Adopted From: NOAA, National Marine Fisheries Service (2012, Final Central Coast Coho Recovery Plan) San Gregorio Creek Priority Areas for Protection and Restoration **Pond Restoratio** oad Upgrades (green **Fish Habitat Restoration: Streams** Fish Habitat Restoration San Steelhead rainbow trout Gregorio Creek. 2015

Secured log fisheries habitat structure installations

#### **Upslope Watershed Restoration: Roads**



Road re-shaping, surfacing, and drainage upgrades to reduce sediment input to fish-bearing streams downslope





#### **Restoration Partners**



Installed structures, 2017





Coho salmon





## Grazing Infrastructure – Fencing, Waterlines, Troughs, Water Pump, Stock Pond & Ranch Road Repairs





## Example: Driscoll Ranch Grazing Improvements



Honda

- 7 new water storage tanks
- 3 solar powered pumps
- 29,000 feet of new pipe (5 ½ miles)
- One new corral
- And, completed repairs to fences, roads, springs, old troughs, and corrals.

### La Honda Creek Open Space Preserve

Map Projection: UTM Zone 10N, NAD 1827 Data Sources: USOS, County of Sam Mafoo, and MROSD. Map Printed November, 2007





Spring 11E





# 2019 - Coastsiders Begin to Contribute to MAA

- 2019 Tax Rate = \$1.60 per \$100,000 of assessed value (AV)
- Equivalent to \$16.00 for \$1M of AV
- Well below the maximum of \$3.18 per \$100,000 AV
- Will begin to appear in county property tax bills starting fall 2019



## Coastside Outreach and Communications

### Meeting with numerous groups and issuing a mailer

- Half Moon Bay Town Mayor, Vice Mayor, City Manager
- San Mateo County Farm Bureau
- Supervisor Horsley
- Pescadero Municipal Advisory Council
- Midcoast Community Council
- Coastside mailing



#### Coastside Brochure





See the complete list of Measure AA Vision Plan projects at www.top25.openspace.org.



#### MIRAMONTES RIDGE PRESERVE

Create access, restore streams, enhance agriculture





PURISIMA CREEK REDWOODS PRESERVE Build Purisima-to-the-Sea Trail, protect watersheds, expand grazing





#### LA HONDA CREEK PRESERVE

Protect endangered wildlife, expand public access and grazing





#### RUSSIAN RIDGE PRESERVE

Preserve San Gregorio watershed, extend Bay Area Ridge Trail













## Coastside Brochure

#### **ENJOY YOUR COASTSIDE OPEN SPACE**



#### Purisima Creek Redwoods Preserve Redwoods

This preserve's centerpiece is Purisima Creek Canyon, with towering redwoods, rushing creeks and an understory of ferns, berries and wildflowers. Surrounding coastal scrub and mixed hardwood forests offer magnificent views of the coast. More than 24 miles of trails provide opportunities for visitors of all abilities.

### La Honda Creek Preserve

This preserve offers 10 miles of trails through ranchland alongside grazing cattle and shaded creeks. Rolling grasslands to the south provide spectacular panoramic views, while the northern area features redwood forests. The preserve's size and diversity provide excellent wildlife habitat, making it a popular birding destination.

\*Dog access by permit only on designated trails.





#### 

The Mindego Hill Trail winds through a working cattle ranch and up to the summit of this iconic landmark, with sweeping 360-degree vistas of the coast and Santa Cruz Mountains. Views can also be enjoyed near the parking area from a wheelchair-accessible terrace. Reach this coastal area of Russian Ridge Preserve, known for its showy spring wildflowers, from Alpine Road.

#### Daniels Nature Center Skyline Ridge Preserve

The David C. Daniels Nature Center is open weekends spring through fall. Volunteers help you explore touchable wildlife skulls, skins and engaging displays about the surrounding environment. A self-guided tour and interpretive signs connect you with nature along the easy-access trail around Alpine Pond. Afterward, enjoy a picnic or explore the surrounding Skyline Ridge Preserve.

#### CONNECT

#### **Free Nature Activities**

Midpen offers free docent-led activities year round, including nature walks, hikes, mountain bike and equestrian rides. Activites are posted at preserves, online and in our newsletter.



#### Volunteer

Over 600 volunteers support Midpen each year by guiding activities and school field trips, patrolling trails, assisting with land stewardship and trail maintenance, and more.

#### **Contact Us**

Midpeninsula Regional Open Space District 330 Distel Circle Los Altos, CA 94022 650-691-1200 info@openspace.org openspace.org












Welcome to Your Coastside Open Space





# Thank You – More to Come!

