





Connect the Coastside

2020 Engagement Summary

Midcoast Community Council, September 23, 2020



Agenda

- Overview of
 outreach efforts
- Summary of feedback & proposed updates
- Next steps

Background

CONNECT THE COASTSIDE

San Mateo County Midcoast Comprehensive Transportation Management Plan Draft

92 35 W-2 0 Miles **Coastal Zone Planning Area** Half Moon Bay Traffic Analysis Area

280

public review. The Public Working Draft of Connect the Coastside is available at the Planning and Building Website: <u>https://plannina.smcaov.org/connect-coastside</u>

This Public Working Draft of Connect the Coastside and will be subject to extensive



January 15, 2020

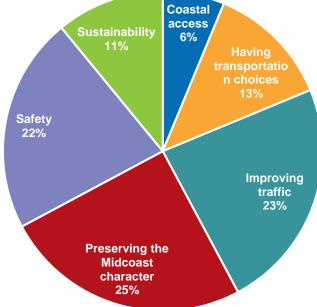
Outreach Efforts



Virtual Community Meetings



In thinking about your transportation priorities, what is most important to you?



Meeting Date and Topic		Approximate # of Attendees
5/30	Overview of Connect the Coastside	40
6/15	Moss Beach, Montara	60
6/30	El Granada, Princeton, Miramar	32

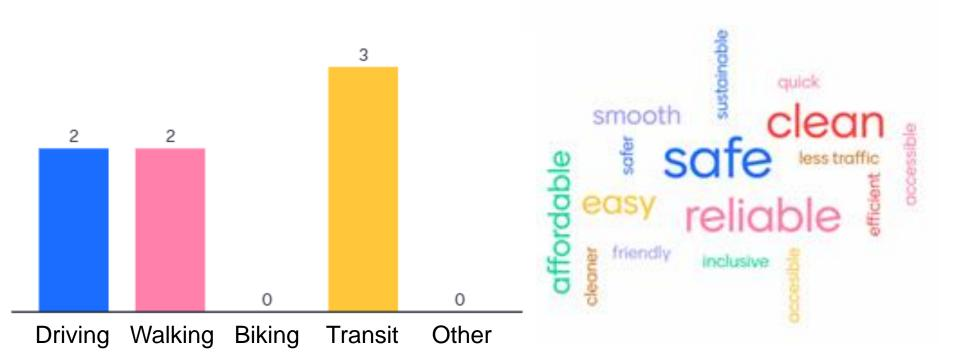
Monolingual Spanish Language Outreach

Outreach Method	<u>Views and</u>	Encuesta de transporte para	
	<u>Responses</u>	el plan de Conectar la Costa 👘 🎯	
20-minute recorded presentation	14 views	;Queremos escuchar sus opiniones! ¿Qué tipo de mejoras de transporte son más importantes para ayudarle a moverse por la media costa (Midcoast)? El Condado de San Mateo está trabajando en un plan para mejorar el transporte en la media costa, llamado Conectar la Costa. El plan recomendarà proyectos para que sea más fácil y seguro caminar, andar en bicicleta, conducir y vigiar en autobis en la Midcoast. Conectar la Costa se enfoca en Montara, Moss Beach, El Granada, Princeton, Miramar, la Carretera 1 y la 92. Por favor complete esta encuesta anónima. Sus respuestas se usarán para ayudar a seleccionar y priorizar proyectos futuros de transporte en la Midcoast. Ejemplos de mejoras de transporte que podrían recomendarse en el plan: Caminar: banquetas, cruces peatonales Andar en bicicleta: carriles y estacionamiento para bicicletas » Un camino para caminar y andar en bicicleta que será paralelo pero separado de la autopista 1 Tránsito público: más paradas de autobis o bancas Manejar: semáforos, circulación giratorias, estacionamientos para estacionar y viajar en el autobás, letreros 1. ¿En qué parte de las media costa vive y trabaja? (Circule su respuesta) Vivo en: Montara, Moss Beach, Princeton, El Granada, Miramar, Half Moon Bay, Otro	
Ayudando Latinos a Sonar	137 views, 2		
(ALAS) Facebook Spanish video & comments	comments		
Coastside Hope Spanish video & comments	77 views		
Coastside Hope English video & comments	92 views	Bicicleta Autobús Compartir Manejar Caminar Otro 3. ¿Qué desafíos enfrentas cuando tratas de moverte por las áreas de la Midcoast? 4. ¿Qué mejoras de transporte son más importantes para ayudarle a moverse más fácilmente?	
Paper Survey	25 returned, 16 in Spanish and 9 in English	5. ¿Hay calles e intersecciones específicas en la Midcoast que le gustaría ver mejoraradas?	
Online Survey	8 responses	electrónico o número de teléfono: 	
Phone Survey	6 phone surveys completed in Spanish	tomar la encuesta por teléfono o si tiene preguntas, llame a Ellie Dallman al 650- 363-4165 o por email a kfaulkner@smcgov.org. Aprenda más en tinyurl.com/coastside2020	

Youth Group Meeting

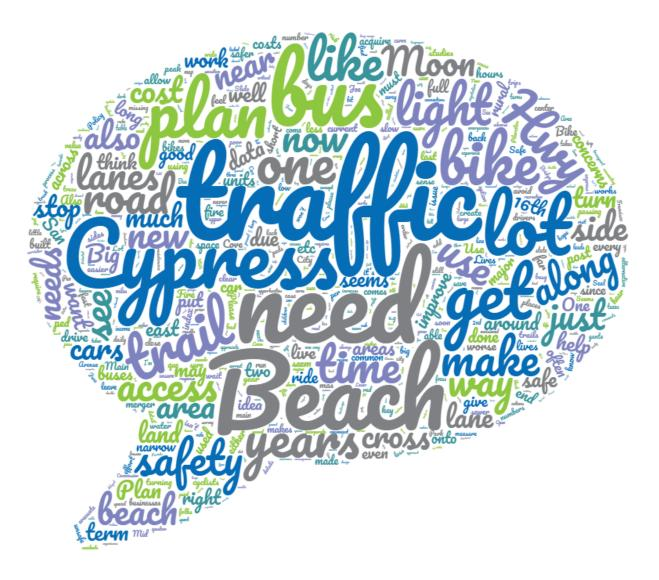
Which mode do you most want to see improved?

What is your vision for transportation on the Coast?



Outreach Method	<u>Attendees</u>
July 7, 2020 Youth focus group	7 youth and 2 staff members from YLI

Broad Themes



Feedback & Proposed Updates

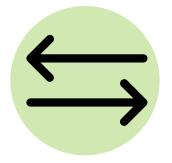
Categories of Feedback



Slide Symbols

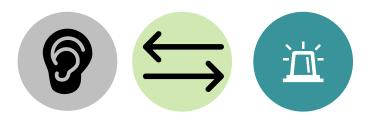


What we heard from stakeholders



Proposed changes to the Plan

Overarching Concerns




- Environment
- Sustainability
- Midcoast character
- History
- Emergency response
- Evacuation
- ADA Accessibility



Data

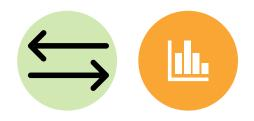
Traffic Analysis & Development

- Clarifying analysis
- Inconsistencies
- Dates of data collection
- Half Moon Bay forecasts



Example of manual data collection

Data Traffic Analysis & Development






- Confirming accuracy of analysis
- Edits to tables, text, forecast terminology
- Half Moon Bay coordination

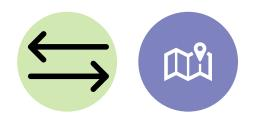
Land Use Policies and Development


- Limit development
- Mandatory lot merger and retirement programs
- Connection to current proposed developments





Land Use Policies and Development






- Lot merger voluntary for 1 year
- No changes to lot retirement
- Clarify ties to current proposed developments

Active Transportation Pedestrian Crossings

- Unsafe to cross highways
- More crossing infrastructure
- Connect destinations
- Traffic flow



Active Transportation Pedestrian Crossings





- Community-based design process
- Highway 1 Safety & Mobility
- Ped overpass at northern Carlos Street
- Additional locations
 for consideration

Active Transportation Bikeways

- More and better bikeways
- Poor lighting, pavement quality
- High car speeds
- Environmental impacts





Active Transportation Bikeways






- Consistency with other plans
- Highway 92 change to Class III with wide shoulders
- Bike parking

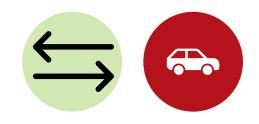
Driving Intersection Control

- Traffic congestion
- Safety
- Divided over signal v. roundabout



Driving Intersection Control






- Recommend
 roundabouts on
 Highway 1, pending
 Intersection Control
 Evaluation
- Recommend signals on Highway 92, pending Intersection Control Evaluation

Driving Parking

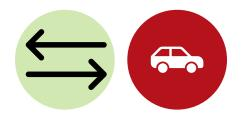


- Divided on need and locations for parking
- Neighborhood impacts
- Impacts on traffic and environment



Driving Parking





- Local Coastal Program
- Coastside Access Study
- Remove Etheldore
 Park and Ride
- Collaborative process to determine park and ride lots

Transit Buses

- Improved amenities
- Express and school buses
- Weekend shuttles
- Concern about new
 bus stop locations



Transit Buses






- Remove re-routing of SamTrans bus and stop at 16th / Carlos
- Add description of needs and costs
- Engage SamTrans to increase service

Planning Process Phasing and Implementation



- Implementation
 timeline
- Phased project implementation
- Interim solutions
- Match projects to funding sources



Planning Process Phasing and Implementation



From San Mateo County Office of Education, <u>https://www.smcoe.org/for-schools/safe-and-supportive-schools/safe-routes-to-school/</u>

- Augment Chapter 6 Implementation
 - Short, Medium,
 Long-term
 - Interim solution ideas
 - Additional funding description

Next Steps

THE MENT

ART

Breakwarer Constructed by

SAN MATEO COUNTY

CORPS OF ENGINEERS

OR COMMISSION

ARBOR

Sep 2020 to Apr 2021

Update Plan (Sep-Oct 2020)



MCC, Planning Commission (Nov-Dec, 2020)



Final Draft + Environmental Documents (Jan-Feb 2021)



Presentations + Board consideration (Feb-Apr 2021)



Thank You!

Questions?

For questions or comments please contact:

Katie Faulkner kfaulkner@smcgov.org Chanda Singh csingh@smcgov.org

To read the full plan and view additional resources, please visit:

https://planning.smcgov.org/connect-coastside