# North Half Moon Bay (Pillar Point Harbor), California


Some of the Southwest **Continuing Authorities Program** (CAP) 111 Project

**Public Meeting** November 8, 2013 Half Moon Bay, CA



**US Army Corps of Engineers BUILDING STRONG** San Francisco District

### Setting







BUILDING STRONG $_{\mathbb{R}}$ 

### Conditions on April 28, 2011

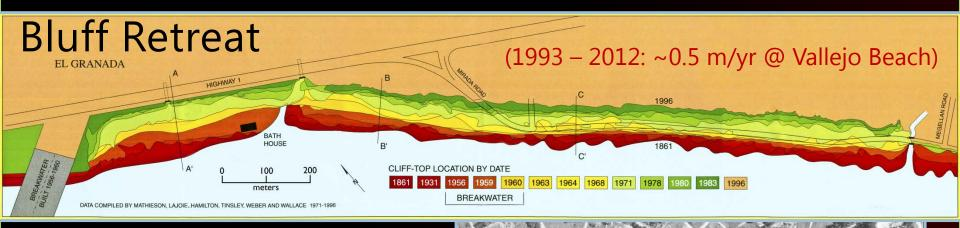







US Army Corps of Engineers San Francisco District

BUILDING STRONG<sub>R</sub>



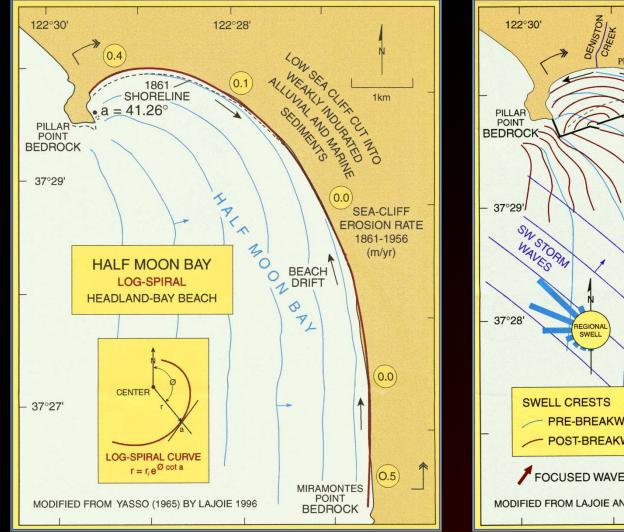


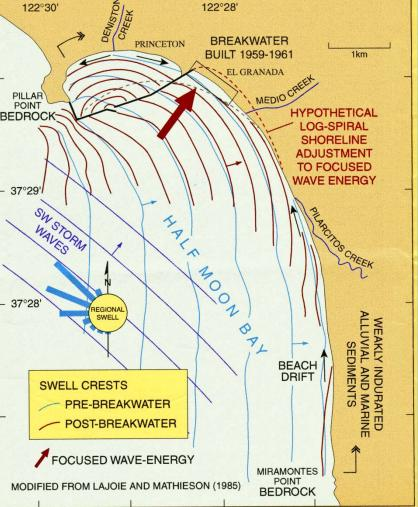


#### 1956 Bluff Edge 2010 Bluff Edge



### Post-Breakwater Changes







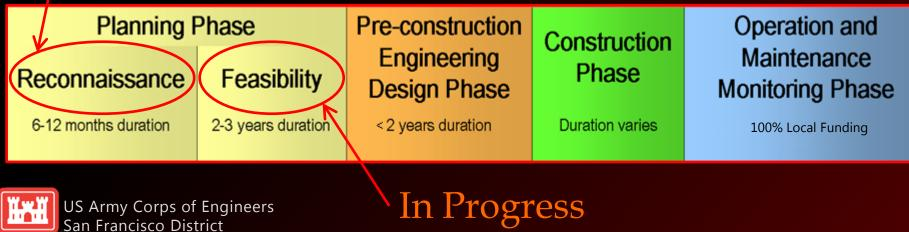
BUILDING STRONG

### Project Development Phases

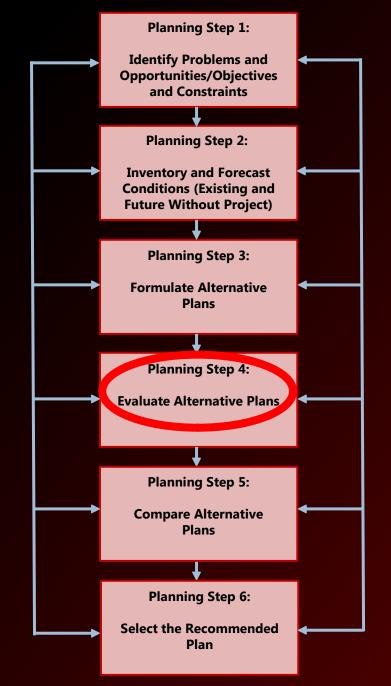
CAP 111: Mitigation of [FUTURE] Damages Caused by a Federal Navigation Project

- New Congressional authorization is not needed
- The federal funding limit is \$5M
- The Non-Federal Sponsor (SMCHD) shares in the costs as prescribed in the Section 111 legislation

#### Completed (216 IA Report)

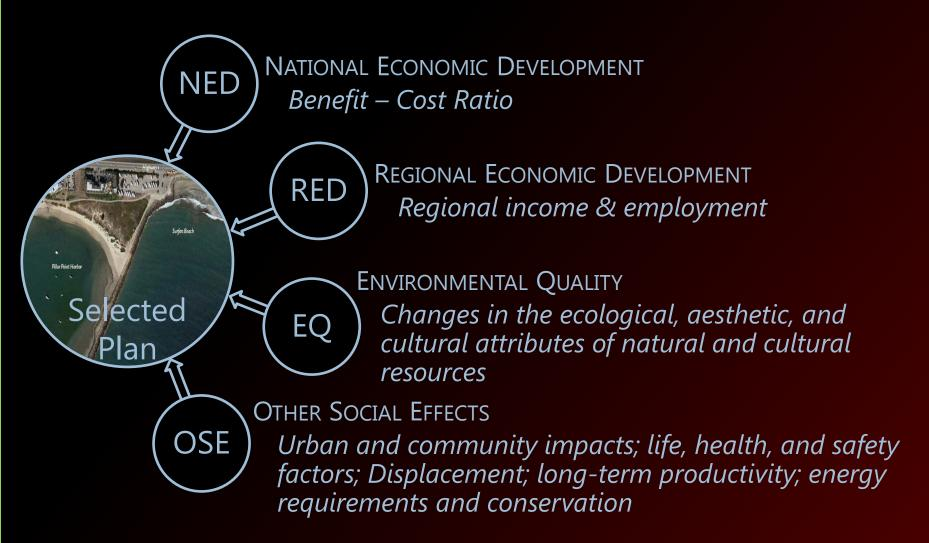


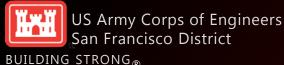
### Six-Step Planning Process

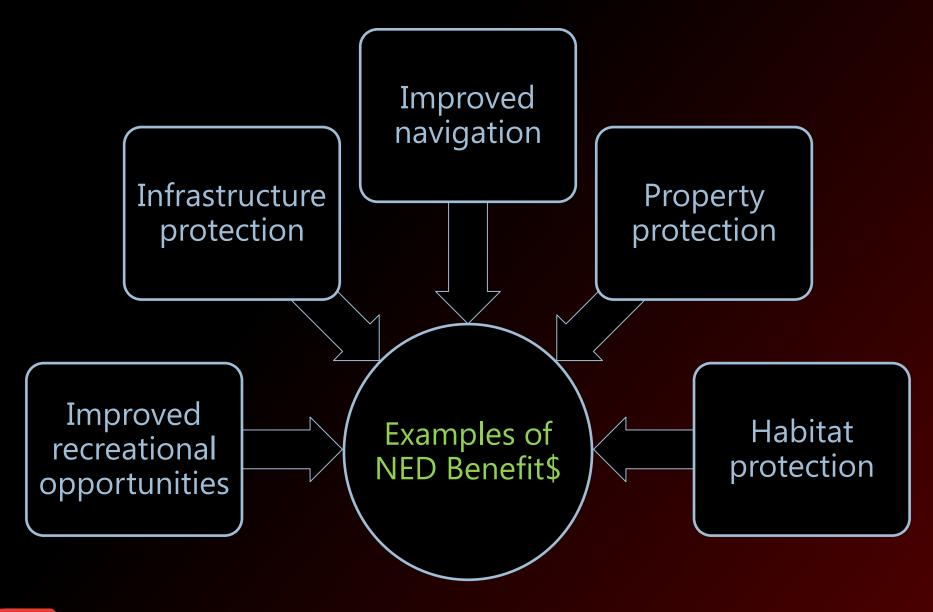




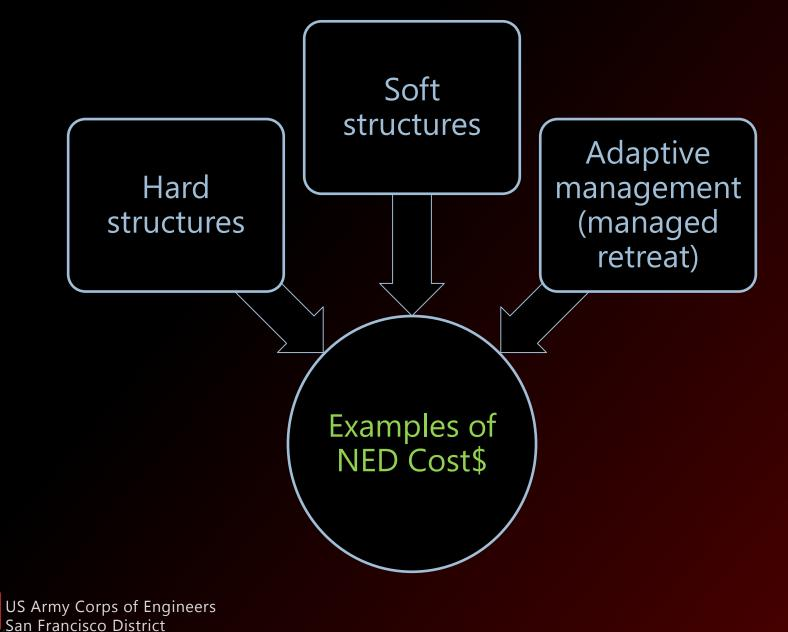
### **Evaluate Alternatives: System of Accounts**







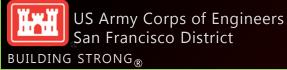




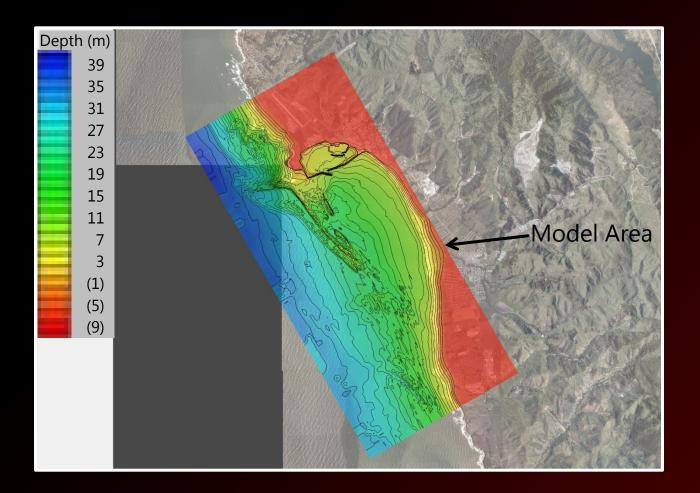
BUILDING STRONG<sub>®</sub>


### CAP 111 Benefit – Cost Ratio (NED)

- 1.0 or Greater => 
  justification does not ensure funding
   e.g., if less than ~2.5 (ratio changes),
  appropriation unlikely
- Less than  $1.0 = > \heartsuit$ , but
  - Evaluate the other accounts (RED, EQ, OSE)
  - Demonstration Project
  - Different USACE authority

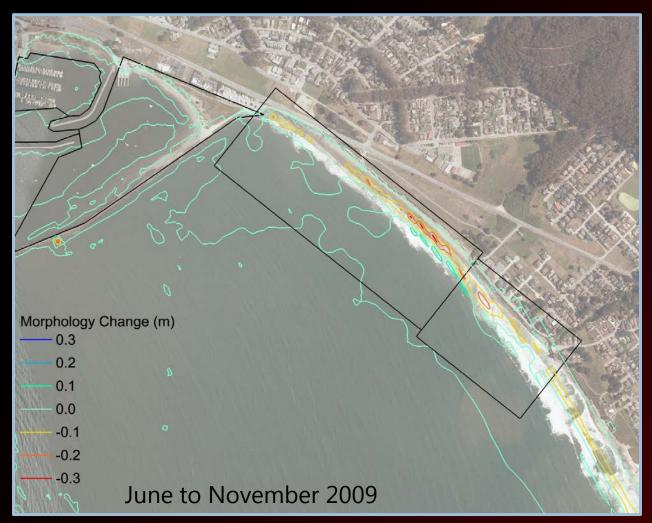


### Numerical Modeling of Beach Placement



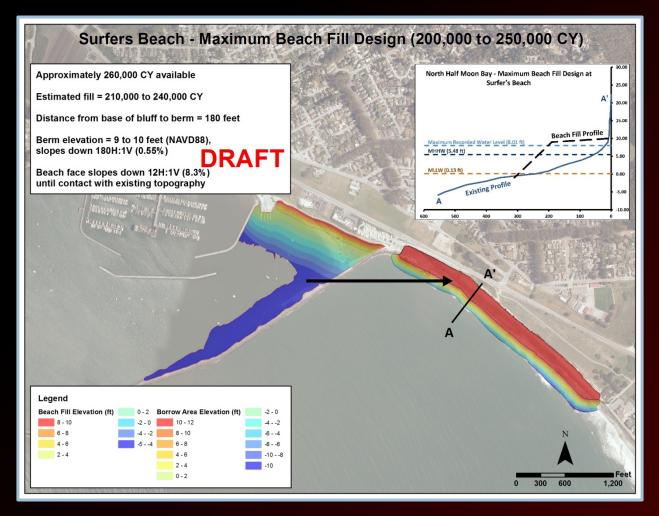


### Modeled erosion and accretion: Existing Conditions





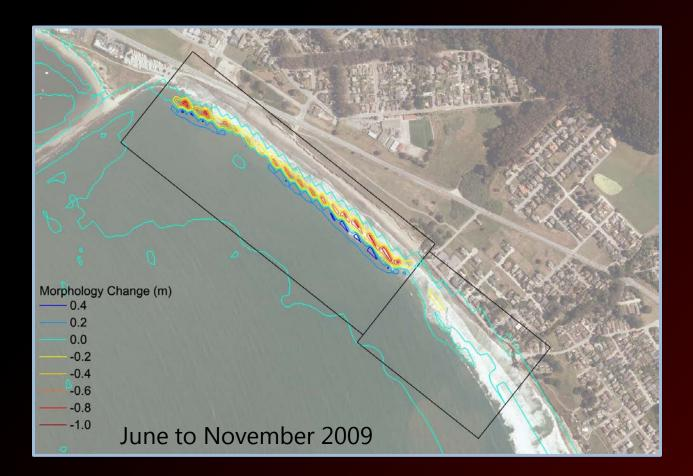
### Engineering Model Results: Maximum Beach Fill Scenario






US Army Corps of Engineers San Francisco District

#### Modeled erosion and accretion: Maximum Beach Fill





### Engineering Model Results: Medium Beach Fill Scenario






US Army Corps of Engineers San Francisco District

### Modeled erosion and accretion: Medium Beach Fill





### Model Estimate of Beach-Fill Life: Medium Beach Fill Scenario (140,000–150,000 yd<sup>3</sup>)

- Typical year (e.g., June 2009 May 2010)
  - Approximately 24,000 yd<sup>3</sup> of sand will erode from the constructed beach. Assuming several consecutive typical years, the all of the placed sand will be gone in approximately 6 years.
  - However, 80 to 90% of the eroded sand will move into the adjacent surf zone in depths of 3 to 10 feet. As a result, approximately 4,000 yd<sup>3</sup> per year will leave the project area, giving a total residence time of approximately 36 years.
- Although not yet modeled, a similar analysis for Ocean Beach (San Francisco) shows that including an El Niño winter will notably shorten the beach-fill lifespan.

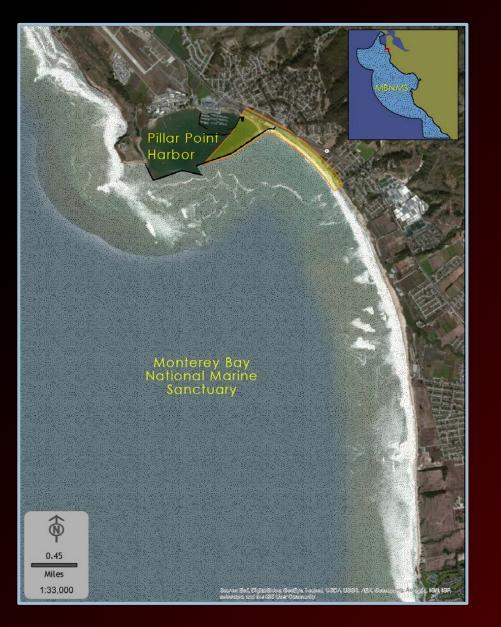


# Study Schedule

- Determine final array of project alternatives ullet
- Complete project coastal and economic modeling
- Complete Draft Detailed Project Report (DPR) and Environmental Assessment (EA)
- Complete agency and public review of DPR and EA
- Finalize DPR and EA with FONSI (Finding of No Significant Impact)
- Submit final DPR and EA to the South Pacific **Division for approval**
- If approved, request funding for Detailed Design & Construction



### Monterey Bay National Marine Sanctuary



US Army Corps of Engineers San Francisco District BUILDING STRONG®

### Project Development Team

Mark Bierman

John Dingler Peter Grenell Richard Stradford Frank Wu James Zoulas

**Project Manager** Economist **Project Planner Non-Federal Sponsor Environmental Manager Coastal Engineer Coastal Engineer** 



### **Contact Information**

Mark Bierman John Dingler James Zoulas Peter Grenell Tom Kendall

mark.d.bierman@usace.army.mil john.r.dingler@usace.army.mil james.g.zoulas@usace.army.mil harbordistrict@smharbor.com thomas.r.kendall@usace.army.mil

