

COMMUNITY MEETING #4 October 3, 2017



INTRODUCTION THE MASTER PLAN TEAM


San Mateo County Parks

- » Gates + Associates (Park & Recreation Planning/Lanscape Architecture)
- » WRA Environmental Consultants (Biological Resources Assessment)
- » Pacific Watershed Associates (Erosion Inventory and Assessment)

Q U A R R Y P A R K M A S T E R P L A N

MEETING OVERVIEW TODAY'S AGENDA

- I. Background Recap
- 2. Project Update
- 3. Table Discussions
- 4. Table Sharing/Summary
- 5. Focus Groups Discussion
- 6. Next Steps



Q U A R R Y P A R K M A S T E R P L A N

INTRODUCTION SCOPE OF MASTER PLAN DOCUMENT

Existing Conditions Assessment

- **Biological Assessment 》**
- Sediment Source Reduction Plan **>>**
- Existing Uses **》**
- » ADA accessibility

Community Outreach Process/Input

Preferred Plan

- Park Uses and Amenities **>>**
- Vehicle and Trail Access and Travel **>>**
- Infrastructure **>>**
- Signage and Interpretive Opportunities **>>**

Management Guidelines

Partnerships

Implementation and Phasing






- Mirada Surf

QUARRY PA

INTRODUCTION PROJECT SCHEDULE



Check web site for updates on survey parks.smcgov.org/quarry-park



QUARRY PARK MASTER PLAN

BACKGROUND EFFORTS TO DATE

Mid-Coast Recreational Needs Assessment (2002) Midcoast Park Action Plan (2007) Granada Community Services District Survey (2016) County Parks Visitor Survey (2016)

Results; Community Interest and Opinion Survey For Local Parks and Recreation Facility Priorities. Granada Community Services District



Consistent Priorities

- » Hiking
- » Dog Walking
- » Cycling
- » Swimming
- » Picnic
- » Playgrounds

Visitor Use/Non-Use Parks Study SAN MATEO COUNTY PARKS DEPARTMENT 2015-2016 Ruby N. Turalba, MPH, Lecture & R Patrick Tierney, PhD, Professor & P Patrick Tierney, PhD, Professor & R Ryan Tachibana, Research Assistant



BACKGROUND RECENT IMPROVEMENTS

- » Surfer's Beach Coastal Trail Improvements
- » Mirada Surf Coastal Trail
- » San Vicente Creek Restoration
- » Moss Beach Park
- » Clipper Ridge Playground
- » Quarry Park Playground



Moss Beach Playground



Mirada Surf Phase III



San Vicente Creek Restoration



Surfer's Beach





BACKGROUND PARALLEL TRAIL






BACKGROUND DOGS IN PARKS

 » Dog management committee currently developing policy recommendations, which are to be presented to Parks
Commission in December 2017






Q U A R R R Y P A R K P L A N

PROJECT UPDATE EFFORTS SINCE MAY

- » 3 Community Meetings (one on-site)
- » Online Survey Results
- » Technical Studies Analysis
- » Draft Trail Plan
- » Alternatives for Entry Area



Q U A R R Y P A R K M A S T E R P L A N

PROJECT UPDATE COMMUNITY MEETING #1

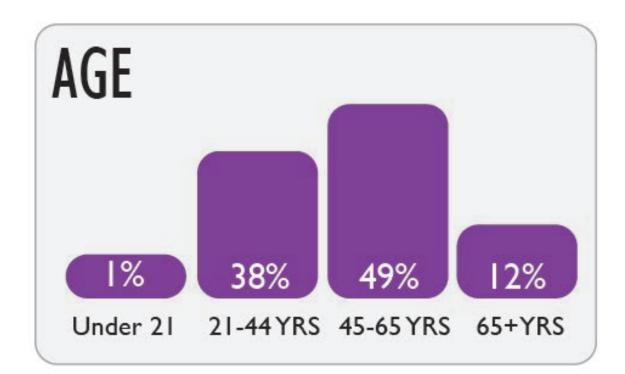
- » Project Scope and Background
- » Breakout Stations
 - Trails Network
 - Existing and Potential Uses
 - Technical Studies
- » Feedback helped inform survey questions
 - desire for designated trails for mountain biking
 - dogs access a priority
 - concerns about drainage/erosion
 - concerns about fire
 - desire for pump track
 - concerns about native vs. invasive vegetation






TOTAL # OF ONLINE SURVEY PARTICIPANTS: 235

OPENED JUNE 12, 2017 RESPONSE COLLECTED FOR 37 DAYS







Q U A R R Y P A R K M A S T E R P L A N

PARK IMPROVEMENTS: HOW IMPORTANT ARE THE FOLLOWING POTENTIAL PARK IMPROVEMENTS?



Downhill Mountain **Bike Trails** 58%

36%



Educational Signage

50%



Pump Track

46%



Interpretive Programs

39%







Bocce Courts 30%



Disc Golf 27%

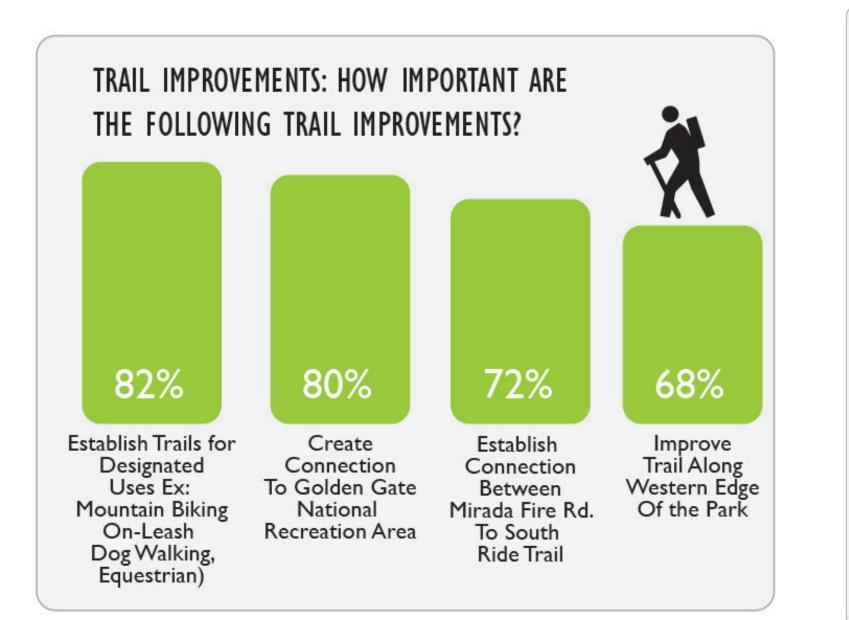


Stage for Performances 27%

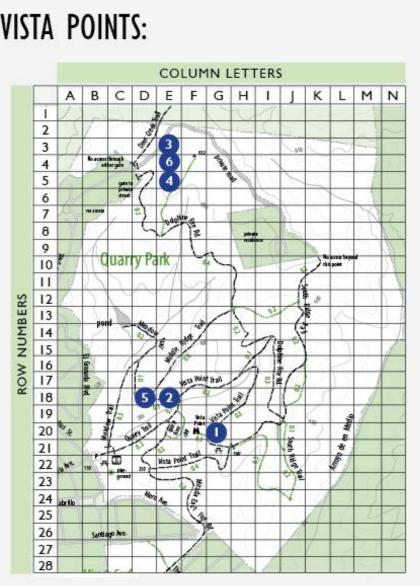


» E-mails received requesting







VISTA POINTS:

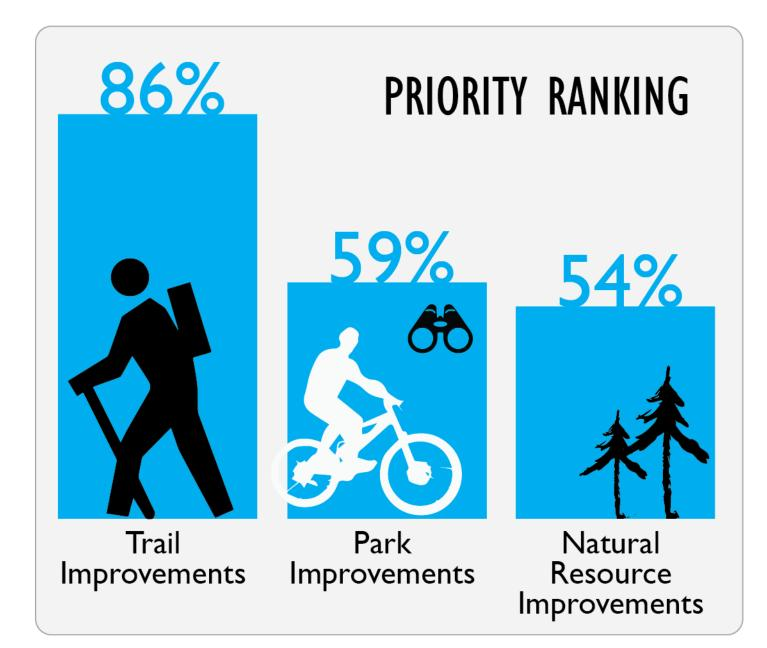


QUARRY PARK



*25% Of the comments requested off leash dog trails







QUARRY PARK MASTER PLAN

PROJECT UPDATE COMMUNITY MEETING #2

| PRIORITY MATRIX | | | | | |
|---------------------------------|--|-------------------|------------------------|------------------|---------|
| | PARK Activity | VERY IMPORTANT | SOME WHAT IMPORTANT | NOT IMPORTANT | RANKING |
| Fenced Off Leash Dog Park | | 15 | | | 2 |
| Pump Track | | 20 | | | 1 |
| Additional Parking | | 11 | | | 3 |
| Bocce Courts | | 5 | 7 | | 5 |
| Disc Golf | | 8 | | | 4 |
| Pickleball | | 12 | | 7 | 6 |
| ? Other | Horse shoes Stage Area Horse Access Signage/Wetland Restoration | 8 8 7 7 | | | |

» Review Draft Trail Map » Explore Program Options for Entry Area



PROJECT UPDATE COMMUNITY MEETING #3



- » On-site Review of Trail Plan
- » Discussed Alternatives for Entry Area



Q U A R R Y P A R K M A S T E R P L A N

PROJECT UPDATE SEDIMENT SOURCE ASSESSMENT



Quarry Park Overlook



Run-off into residential areas

» Overlook closed for safety due to erosion - Master Plan to proposes new location

- » Decision made to retain existing pond for:
 - Drainage functions
 - Program opportunities (rest area, educational signage)
- » Team identifies priority areas for drainage and roads/trails to maintain/improve. Considerations:
 - Public health and safety
 - Biological sensitivity and ecological function
 - Accessibility
 - Preferred road/trail network and park uses
 - Aesthetics
 - Costs







PROJECT UPDATE **BIOLOGICAL ASSESSMENT**



Woodland Strawberry



Northern Coastal Scrub

» Restoration possibilities extremely limited due to size of site, extent of invasive species and very limited budgets.

» Best potential is to preserve/enhance/expand northern coastal scrub areas on edges of site


» Team has identified potential enhancement opportunities to synergize with other repairs or improvements.



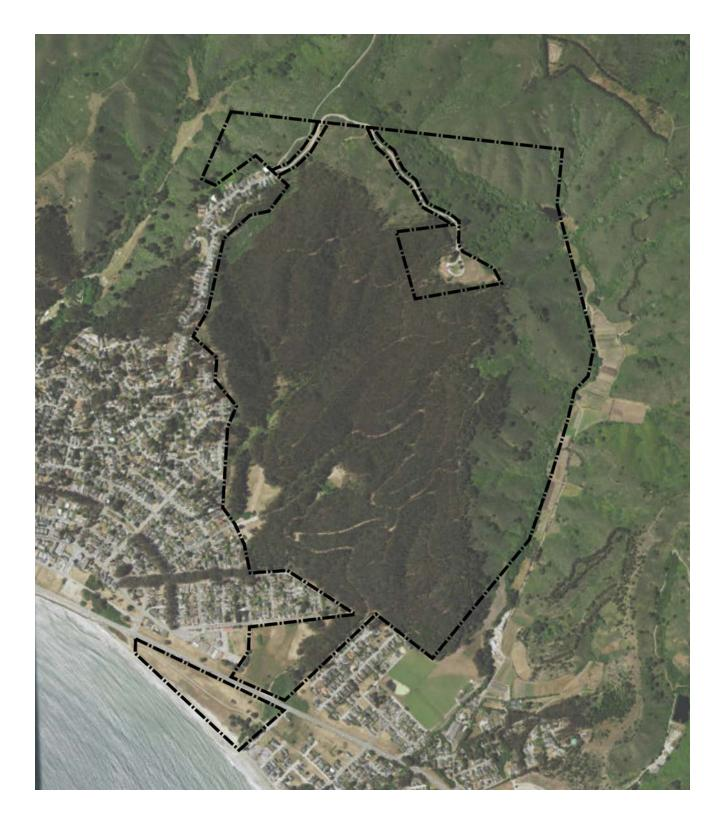


PROJECT UPDATE FIRE MANAGEMENT

- » A key consideration in developing the roads/trails network and prioritizing recommendations
- » Maintenance of existing fire buffers on north and south sides of the park
- » Master plan to identify fire management goals and priorities for when funds become available.



DRAFT TRAILS NETWORK



Considerations

- » Importance for emergency vehicle access, fire management, maintenance
- » Impacts on sediment/drainage
- » Impacts on natural resources
- » Recreation value
- » Creation of loops and connections





DRAFT TRAILS NETWORK MULTIPLE USE TRAILS



- » Improve multi-use trail networks
- trails
- » Provide networks for maintenance, fire management and safety
- » Provide educational, information and interpretive trail signage system
- » Relocate look out

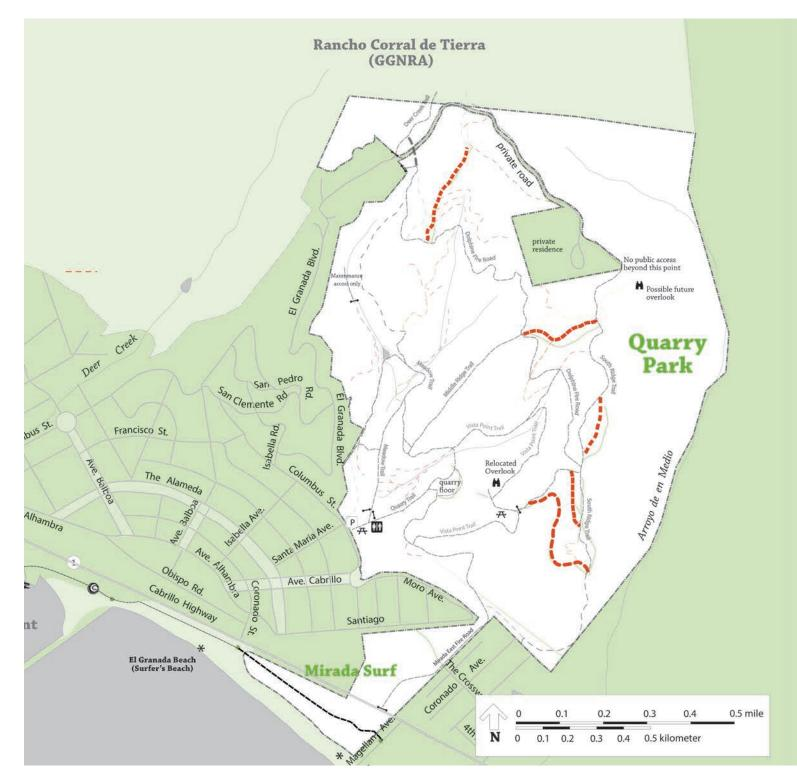


» Decommission non-essential problematic

» Continue use of Quarry Floor for events



DRAFT TRAILS NETWORK HIKING ONLY TRAILS -



- Bicycles not permitted **>>**
- Signage **>>**



QUARRY PARK MASTER PLAN

DRAFT TRAILS NETWORK MOUNTAIN BIKE ONLY TRAILS

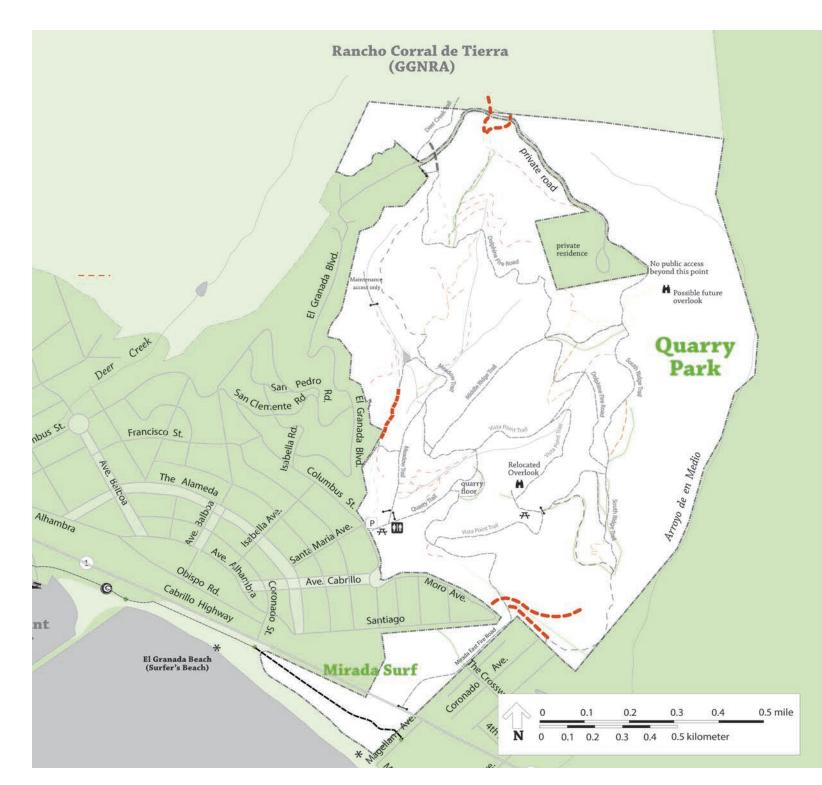


- identified
- » Revision to County ordinance to be recommended
- » Signage to be recommended (identification, safety)

» Potential downhill mountain bike trails



DRAFT TRAILS NETWORK CONNECTIONS



- » Recommended connections to explored)

- Ridge Trail



GGNRA (needed easements to be

» Connection between South Ridge Trail and Mirada Surf East to create loop » Access from end of El Granada Blvd. » Connect Mirada East Road & South







PROS

- Exercise and socialize dogs **>>**
- Social activity for owners, creates "dog owner" **>>** community
- Dog activity contained, dog waste contained **>>**
- Serves community need **>>**
- Reduces conflicts on trails **>>**

CONS

- High maintenance commitment **>>**
- Significant construction costs **>>**
- Waste Management **>>**
- Reduces flexible space in meadow area **>>**
- Increased traffic **>>**









PROS


- Attracts youth outdoors for active exercise **>>**
- Serves community need **>>**
- Social activity **》**
- Builds skills **》**
- Build Stewardship volunteer involvement for maintenance & management **>>**

CONS

- Ongoing maintenance costs \gg
- Noise and dust **>>**
- Construction disruption to import soil **》**
- Significant construction costs **>>**
- Users age, continual volunteer recruitment **>>**
- Liability issue **>>**

2: PUMP TRACK





PROS


- Low impact, small physical footprint **》**
- Social activity **>>**
- Family and age friendly **>>**
- Compatible with adjacent uses **>>**
- Retains flexible use space **>>**

CONS

- Ongoing maintenance **>>**
- Limited number of users at one time **>>**
- Moderate construction costs **>>**

3: BOCCE BALL





PROS

- Active use, small groups **>>**
- Age friendly **>>**
- Increasing in popularity **>>**
- Serves community need **>>**
- Social activity **>>**
- Promotes fitness **>>**

CONS

- Requires paved court surface and fencing **>>**
- Takes up flexible space in meadow **>>**
- High construction costs **>>**



4: PICKLE BALL







PROS

- » Low impact: small physical footprints (paths, pads & baskets), low noise
- » Less intense active recreation, does not interfere with trails
- » Social activity
- » Family and age friendly
- » Low maintenance
- » Stewardship: volunteers for maintenance and management
- » Varied terrain & obstacles preferred

CONS

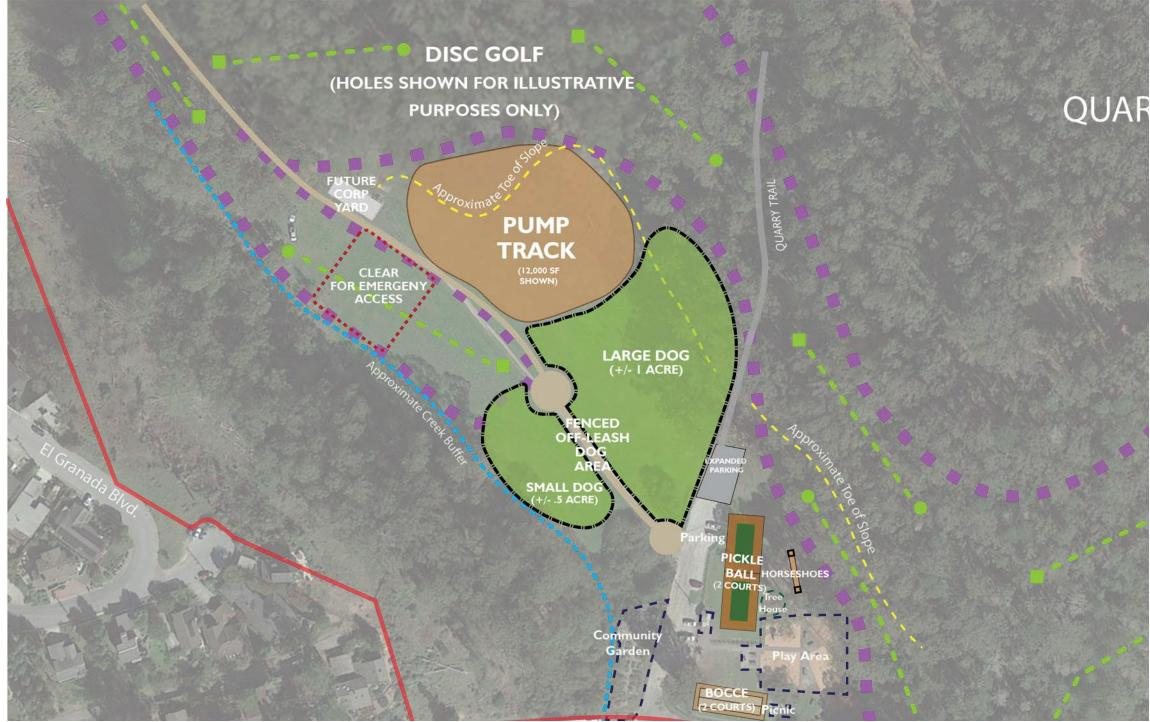
- » Retrieval of discs that miss the targets
- » Tournaments may attract high number of people



5: DISC GOLF

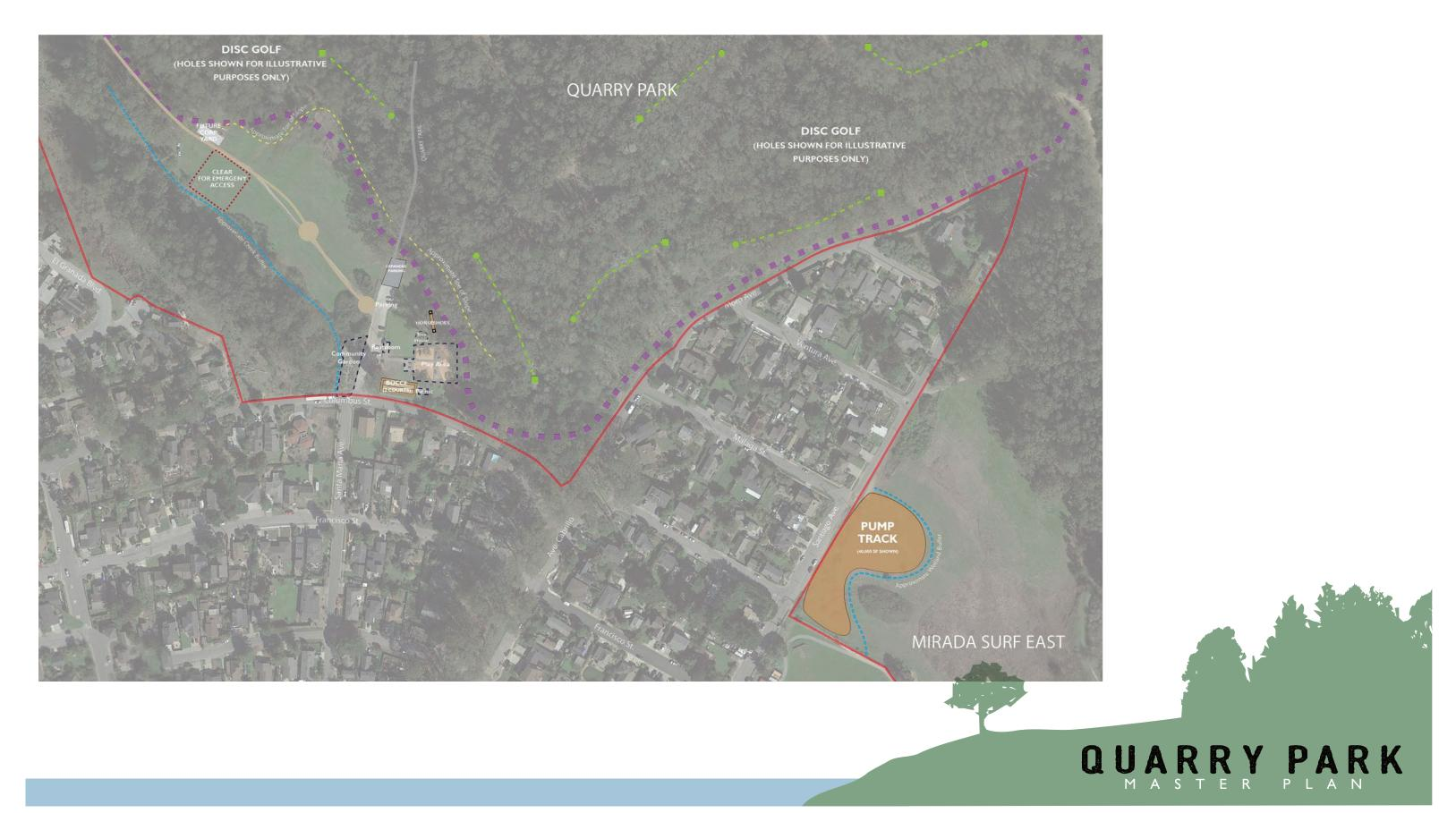




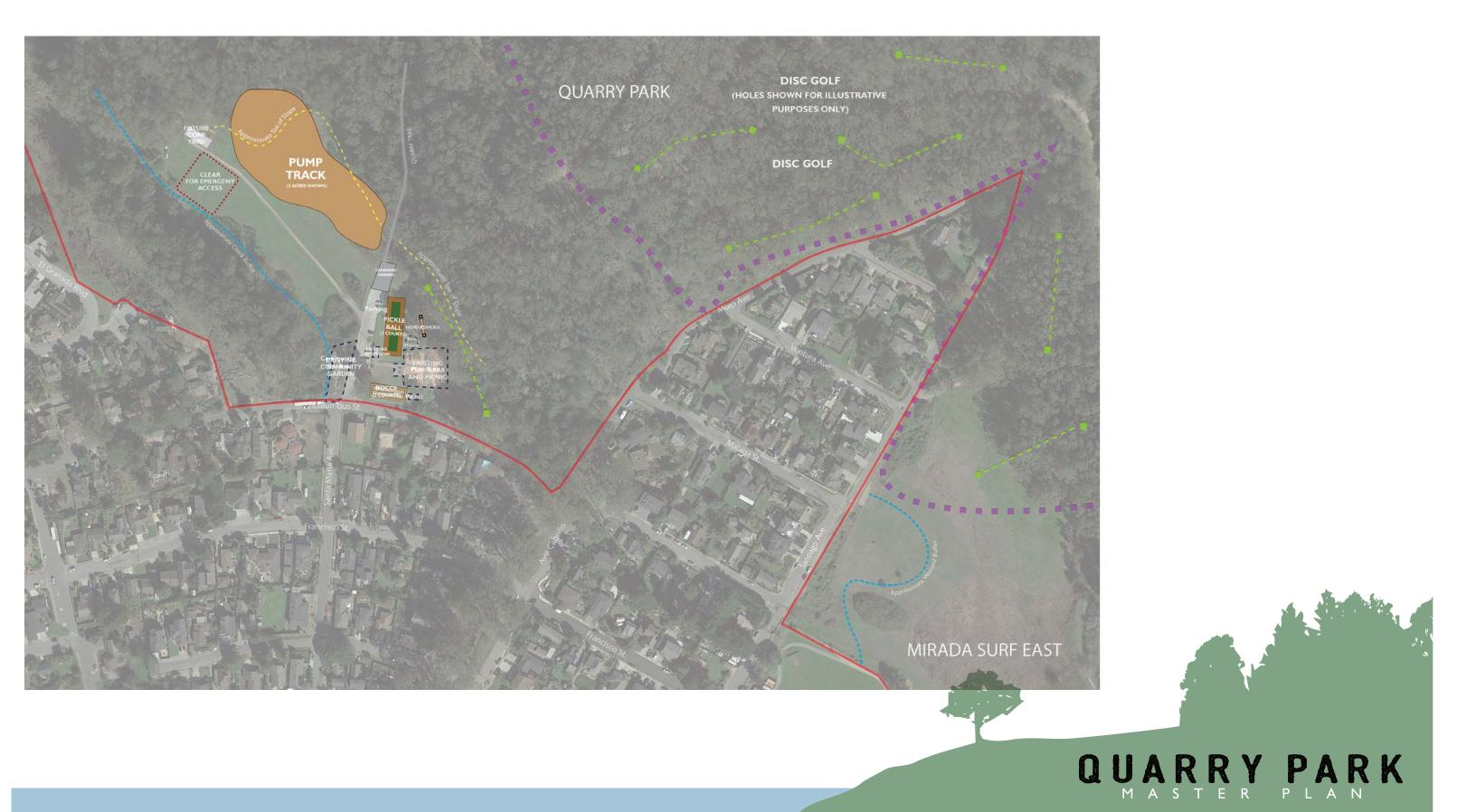




Q U A R R Y M A S T E R P A R K







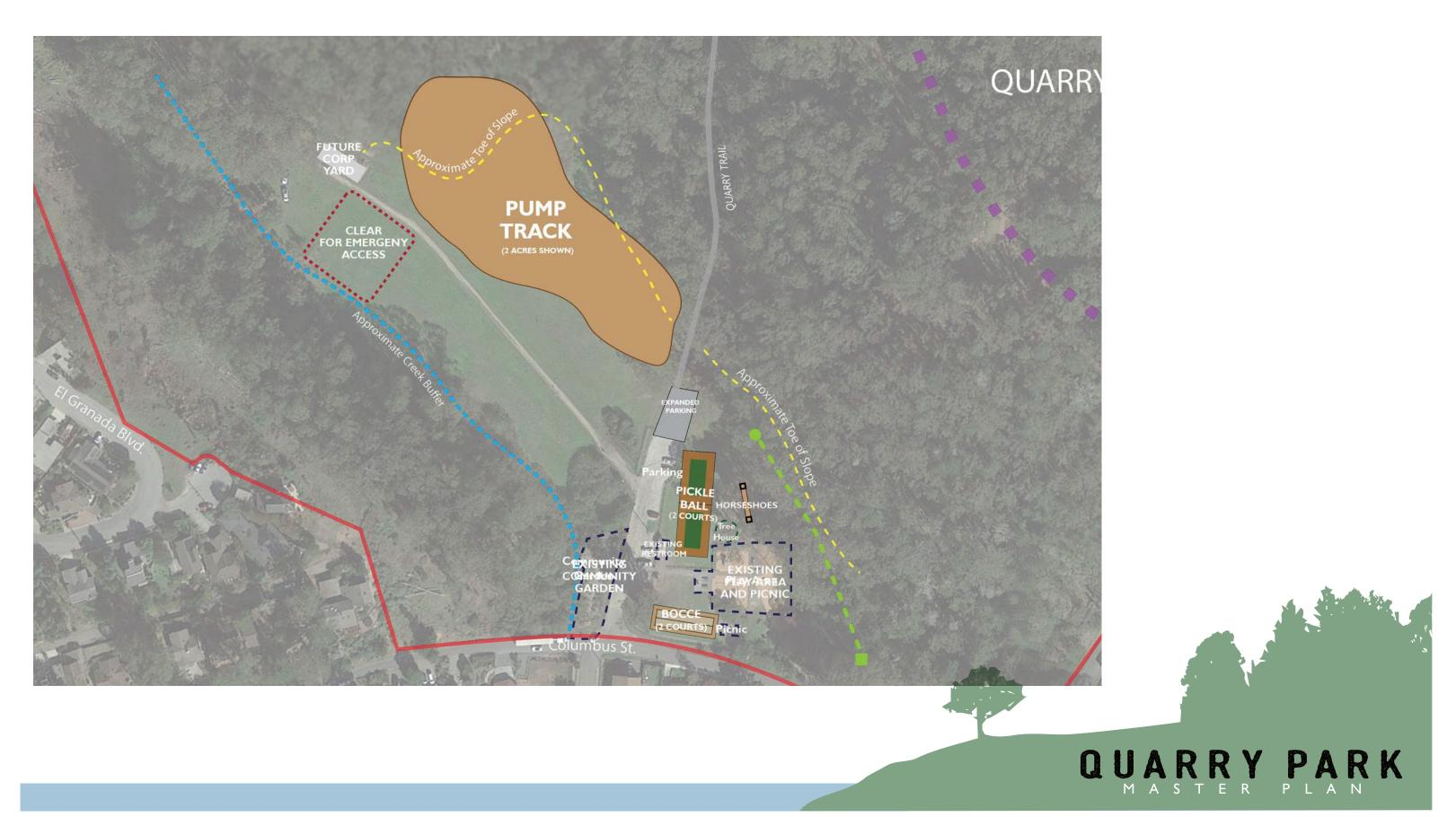


TABLE STATIONS

»REFINE DESIGN CRITERIA »IDENTIFY PREFERRED ALTERNATIVE »SHARE IDEAS





DESIGN CRITERIA



| DESIGN CRITER | IA | | | |
|---|--|--------|--------|--------|
| | Meets Criteria: 1 = Not at all 2 = Somewhat 3 = Very Well | | | |
| | Level of Impact On a scale of 1-5 1 = low, 5 = high | Alt. 1 | Alt. 2 | Alt. 3 |
| Criteria Weight | | | | |
| Preserves natural feel of park | | | | |
| Creates a social center | | | | |
| Appeals to a broader range of users (multigenerational) | | | | |
| Provides family friendly ambiance | | | | |
| Protects sensitive habitat | | | | |
| Retains open meadow/flexible use space | | | | |
| Compatible with adjacent park uses | | | | |
| Promotes outdoor education; connection to nature | | | | |
| Promotes physical activity | | | | |
| Attractive to youth – gets kids outside | | | | |
| Serves community need (lacking elsewhere) | | | | |
| Accommodate dog use | | | | |
| Minimize maintenance costs | | | | |
| Encourages volunteers / stewardship | | | | |
| Minimize noise impacts | | | | |
| Minimize vehicle traffic | | | | |
| Low construction costs/impact | | | | |
| Minimize impact on neighbors | | | | |
| Supports trail use | | | | |
| Other: | | | | |

Q U A R R Y M A S T E R P A R K

| ALTERNATIVE | PROS | CON |
|-------------|------|-----|
| | | |
| | | |
| | | |
| | | |
| | | |



NS



THANK YOU

parks.smcgov.org/quarry-park



Q U A R R R Y P A R K P L A N