


San Mateo County Parks

Green Valley Trail Public Workshop May 11, 2015

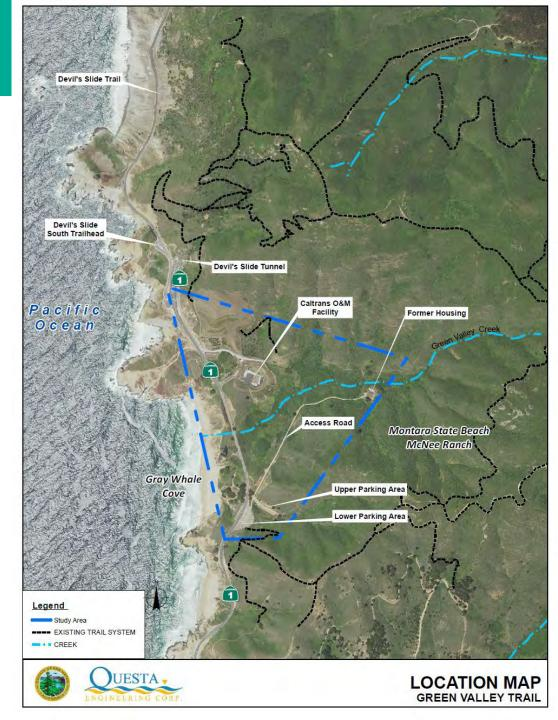


AGENDA

- 6:00 6:15 Welcome and Introductions
- 6:15 6:25 Background and Project History
- 6:25 6:35 Public Involvement Process
- 6:35 7:05 Presentation
- 7:05 7:20 Questions and Answers
- 7:20 7:30 Wrap Up and Next Steps



LOCATION





PROJECT PARTNERS

SMC Parks SMC Public Works SMC Planning SMC Board of Supervisors California Coastal Conservancy California State Parks Caltrans





COMMUNITY OUTREACH

- Workshops and Meetings
- County Parks Website
- Interactive Survey
- Mapping Tool
- Comment Cards





Green Valley Trail Planning Project Workshop #1 - Comment Card

Please write your comments here. Additional space is on the back of the card.

ame:

Email or Phone:

Please note that comments and information submitted become part of the public record. Give this card to a Park Department representative at the end of the meeting.

For more information or to sign up for future notifications, contact Cecily Harris, Project Manager, at 650/363-4027 or charris@smcgov.org.

Project Website: parks.smcgov.org/green-valley-trail-project



COUNTY PARKS WEBSITE





Parks Things To Do Reservations About Us Get Involved

Home

Green Valley Trail Project

Welcome to the Green Valley Trail Web Site. This site is designed to provide project information and to obtain feedback regarding trail alignment options and trail amenities to be provided within Green Valley. Please visit this Web Site periodically for updates on trail planning and to review the ideas of others interested in the Green Valley area.

GIVE US YOUR FEEDBACK

Complete a brief online survey and provide your input on trail options and amenities, and other information that will help the trail planners develop the project plans.

Access our online mapping tool to draw your own trail options, provide comments on the currently recommended trail plan, and upload photographs. Your input using this tool will not initially be viewable by others, but this feature will be changed shortly after the first public meeting, scheduled for May 11, 2015, to allow an open forum and exchange of ideas.

Please provide your initial comments by May 25, 2015. The project trail planning team will review your initial comments and post them to this site. We will use the input to help with trail planning and final engineering.

PROJECT FILES

PDF	Fact Sheet	518.97 KB
PDF	Project Location Map	1.39 MB
PDF	Trail Segment Map	3.18 MB



Search All Departments

View All Departmen

Q



UPDATE

May 2015 - A public workshop has been scheduled for:

Monday, May 11, 2015

at 6pm at the Pacifica Community Center Auditorium

See our flyer (.pdf) for the meeting.

A flyover of the proposed trail site has been posted to Vimeo.

April 2015 - Several technical studies have been prepared:

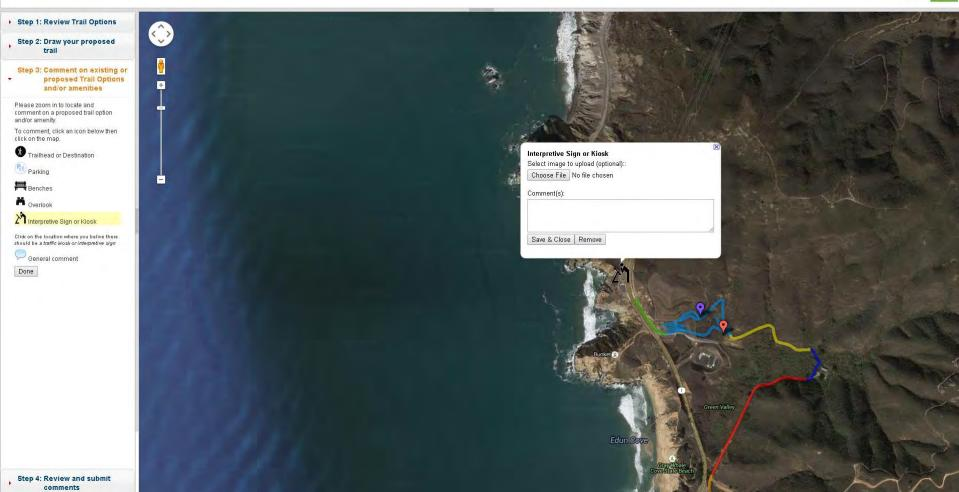


INTERACTIVE MAPPING

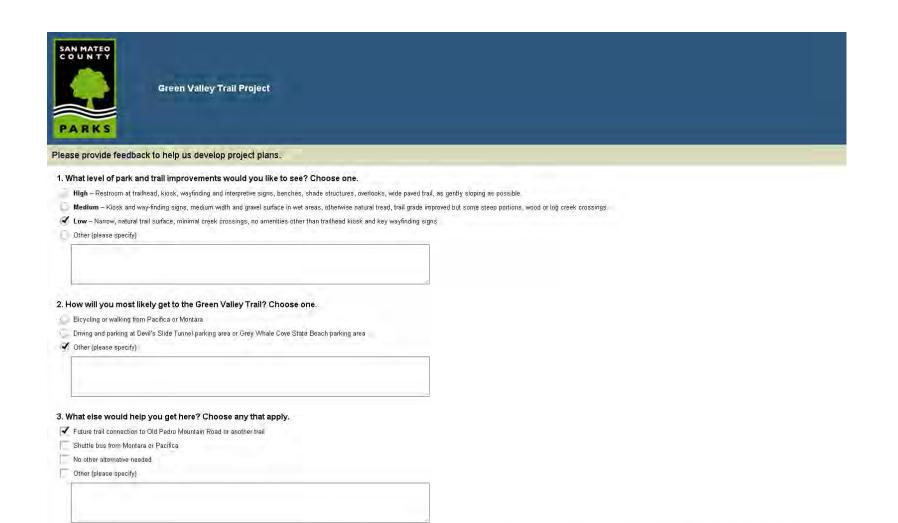
Green Valley Trail Google Map Tool

Follow the steps below to comment on walking or $\mathit{biking trails}$ you would like to see within Green Valley





ONLINE SURVEY



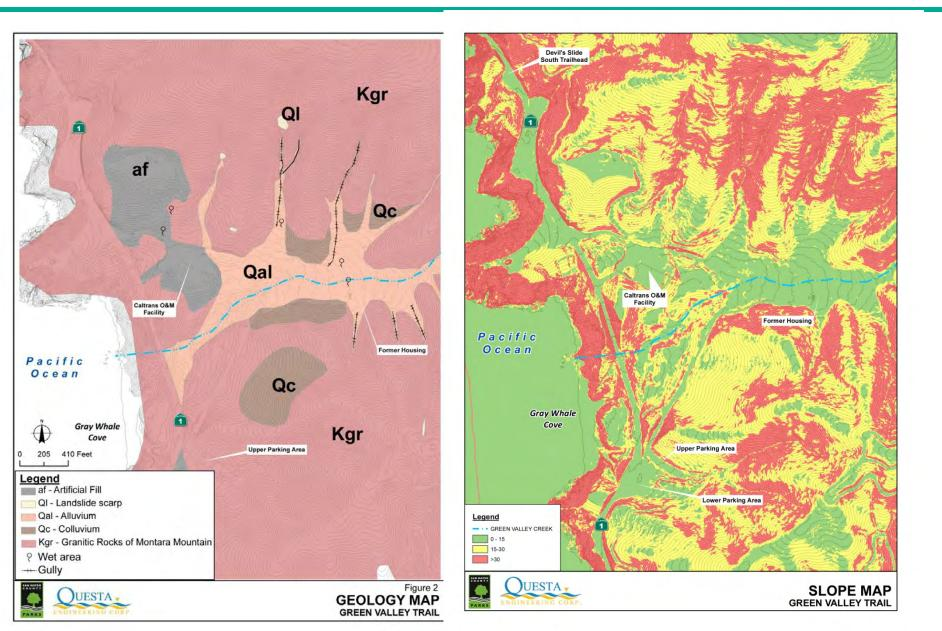
4. Trail Option Preferences: Indicate which option you prefer from the Trail Segment Map for Segment 2 - Hill Climb. If you would like to add your own option, go to the Online Mapping Tool to draw it.

TECHNICAL STUDIES

- Geotechnical Study
- Hydrologic Study
- Biological Assessment



GEOTECHNICAL STUDY



HYDROLOGIC STUDY

A 250⊤

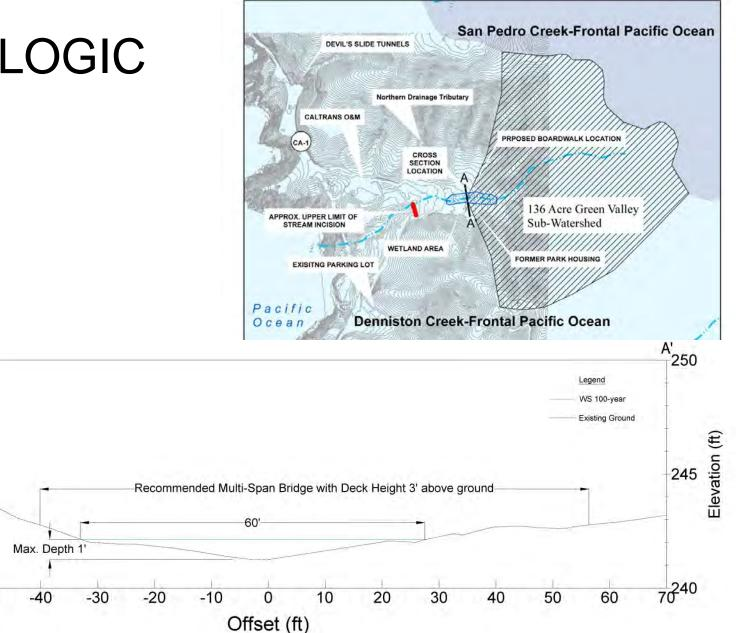
245

240<u>-</u>70

-60

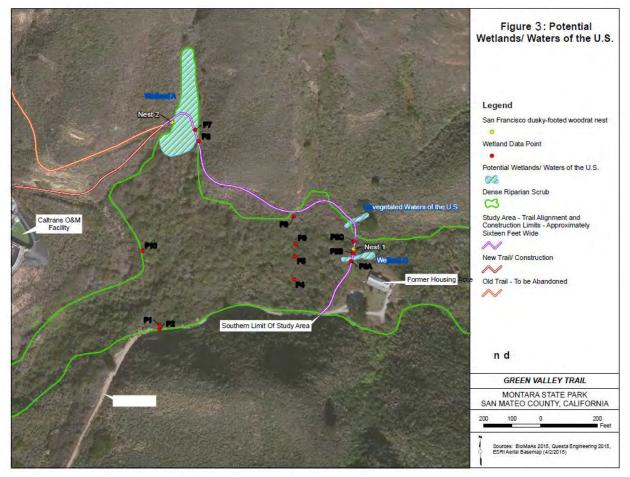
-50

Elevation (ft)



Cross section of the creek and 100-year floodplain in the vicinity of the proposed creek crossing. Max. water depth is 1.0'. Floodplain width is approximately 60' at the proposed structure location. Floodplain width based on HEC-RAS hydraulic model.

BIOLOGICAL ASSESSMENT



- Wetlands Delineation
- Special-Status Plants
- Special-Status Wildlife

SENSITIVE SPECIES





Rana draytonii (California red-legged frog)





Thamnophis sirtalis tetrataenia (San Francisco Garter Snake)

Neotoma fuscipes annectens (San Francisco dusky-footed woodrat)



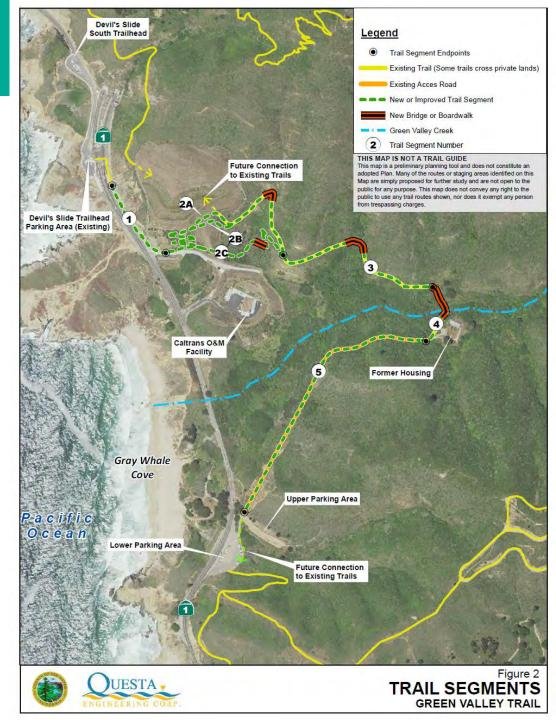
Potentilla hickmanii (Hickman's Cinquefoil)



Amsinckia lunaris (Bent-flowered Fiddleneck)



Polemonium carneum (Oregon polemonium)





Devil's Slide south parking lot



Trail along Highway 1 (heading south)







Revegetation Area







Drainage Crossing







Existing Social Trail



Riparian corridor



Typical Boardwalk



Green Valley Creek







Existing Access Road (looking east)



Existing Access Road (looking southwest)







UPPER PARKING LOT



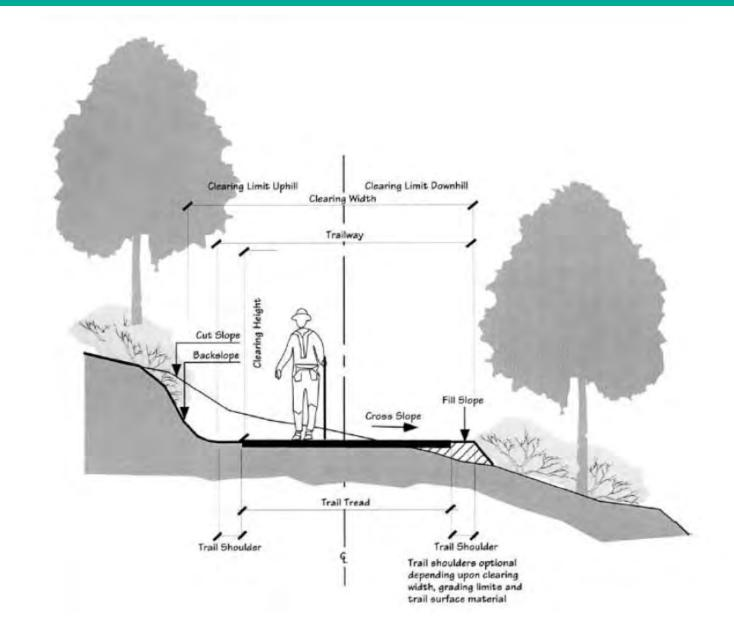




TYPICAL TRAIL SECTION

SAN MATEO

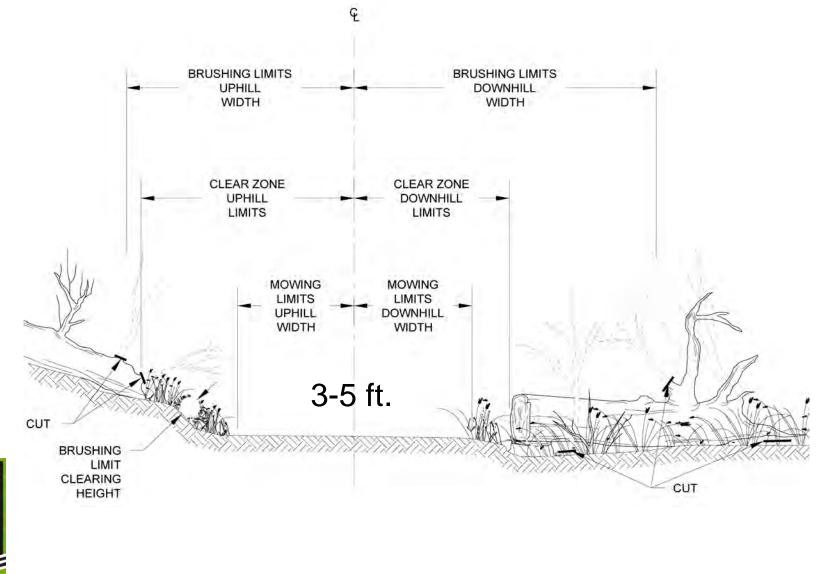
PARKS



TRAIL WIDTH AND CLEARING

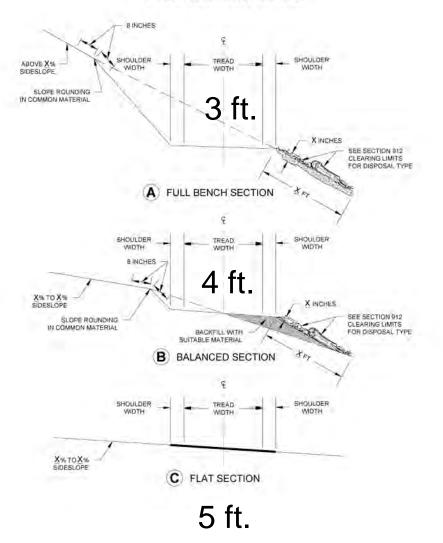
SAN MATEO

PARKS



TYPICAL TRAIL SECTION

TYPICAL TRAIL CROSS SECTIONS



SLOPE FINISH

REMOVE ROOTS THAT PROTRUDE FROM THE BACKSLOPE WITH DIAMETERS GREATER THAN SHOWN IN THE SLOPE AND TRAILBED FINISH TABLE

TRAILBED FINISH

REMOVE LOOSE ROCK ON THE TRAILBED WITH A DIMENSION GREATER THAN SHOWN IN THE SLOPE AND TRAILBED FINISH TABLE.

REMOVE OR REDUCE EMBEDDED ROCK THAT PROTRUDES MORE THAN THE DIMENSIONS SHOWN IN THE SLOPE AND TRAILBED FINISH TABLE.

NOTES.

- SLASH CONSISTS OF LOGS, LIMBS, BRUSH, AND ROCKS PLACED RANDOMLY IN A WAY TO CATCH SEDIMENT MOVEMENT.
- UMB ALL TREES AND SHRUBS AND TAMP SLASH INTO GROUND SO THAT 80% OF SLASH IS IN CONTACT WITH THE GROUND.



- Incorporate Public Input into Concept Plan
- Present Plan at Parks and Recreation Commission August 6, 2015
- Prepare/Refine Design Documents
- Prepare Environmental Assessment and Permits
- Present Project at October 2015 County Planning Commission





San Mateo County Parks

Green Valley Trail Thank You!



Preliminary Design Plans

