#### Parallel Trail (Midcoast Multi-Modal Trail)

#### Midcoast Community Council September 23, 3015

# Project Origins Highway 1 Safety and Mobility Improvement Study, Phase 1



Highway 1 Safety and Mobility Improvement Study

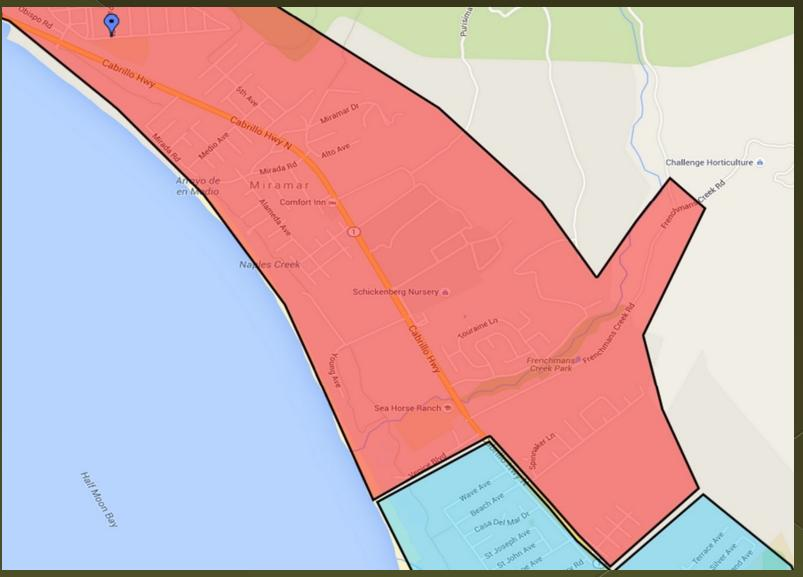
San Mateo County Midcoast Communities: Princeton, El Granada and Miramar, CA



April 2010

Prepared By Local Government Commission Glatting Jackson/Walkable Communities Opticos Design, Inc. Kittelson and Associates, Inc.

#### El Granada Elementary Attendance Boundaries



# **Purpose of Project**

- Continuous, regional bicycle and pedestrian commuter trail for all ages and abilities
- Safe Route to School
- Safe access to neighboring communities, town centers and recreational destinations without having to drive or travel on Highway 1
- Provide alternative means of transportation to mitigate highway congestion

#### Alternatives



#### Alternative 1 (Preferred Alternative)

#### Opportunities

- Direct route to El Granada Elementary School
- No highway crossings needed
- Most direct route
- Entirely within state highway system right-ofway
  - Not likely required to purchase private property
- Identified as the preferred route by the community in prior studies


#### Constraints

- Impacts to environmentally sensitive areas
- Crossing of Arroyo de Medio
- Conflicts with driveway and residential roads
- Potential impact with cultural resources

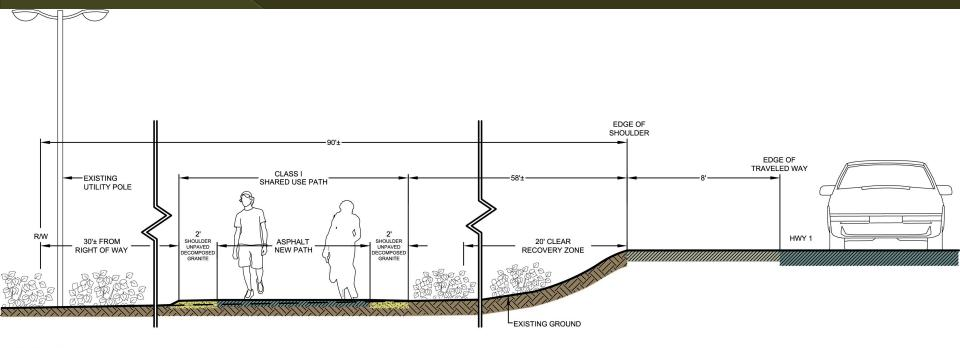
#### **Trail Features**

- Trail width
  - CalTrans minimum standard (8 ft. width and 2 ft. shoulder) or larger?
- Trail Surface
- Safety Features
  - Lighting, sight distance, proximity to highway

#### Alternative 1 (Segment A)



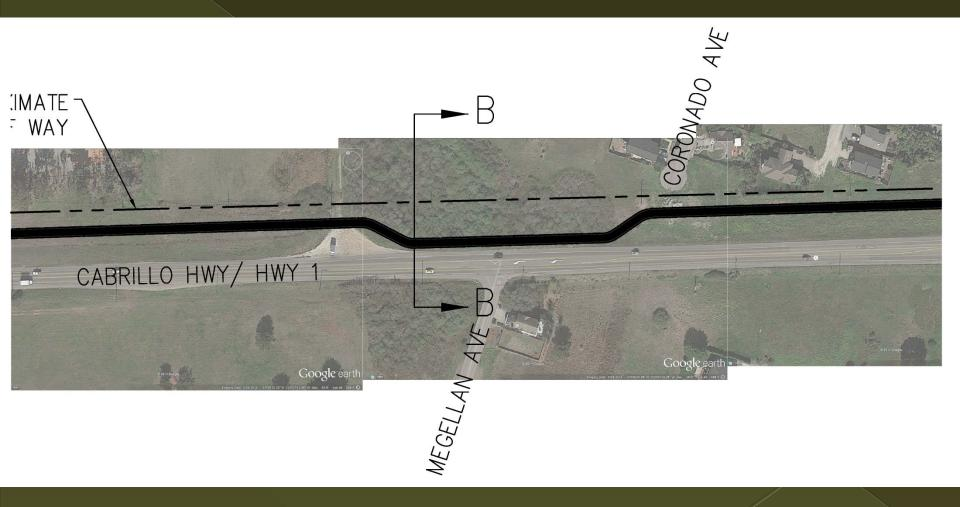
#### Alternative 1 (Segment A)



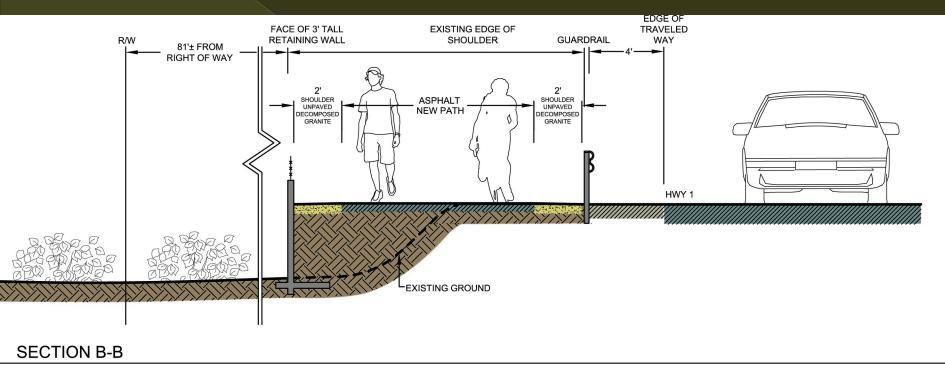


NTS

#### Alternative 1 (Segment B)

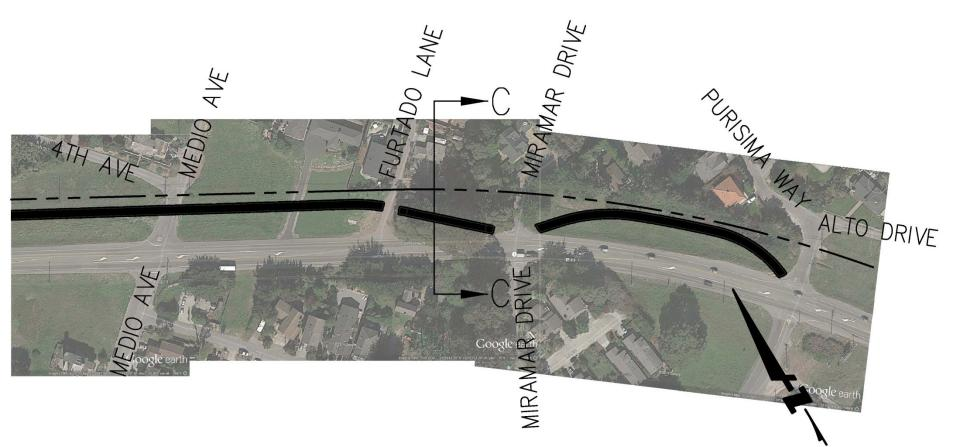


## Alternative 1 (Segment B)

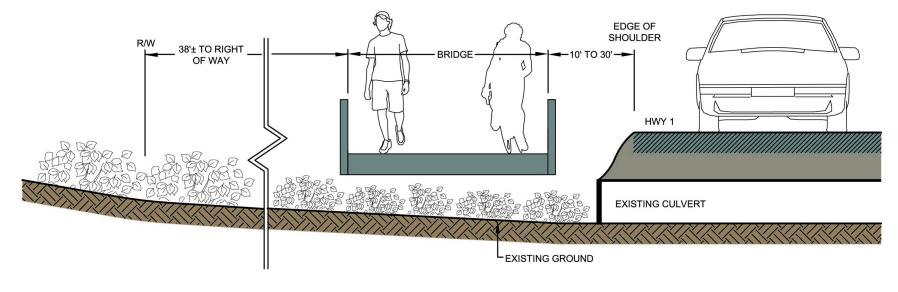


NTS

#### Alternative 1 (Segment C)



#### Alternative 1 (Segment C)



**SECTION C-C** 

NTS

## Next Steps

2015		
1.	Phase 1 Kick-Off Meeting	July 2
1.	Site Visit	July 30
1.	Introductory Public Meeting (Workshop #1) to receive early feedback and to identify preferred trail details (width, material, lighting, etc.)	Sept. 23, 2015
1.	Pre-Project Meetings with Regulatory Analysis	Late August/early September
1.	Initiate CEQA Analysis – Initial Study (IS) including Regulatory Review, Cultural Review and Transportation Review of Preferred Alternative (Alternative 1)	Mid-September
1.	Need to request grant extension from TA	October 2, 2015
1.	Deliver 30% PS&E	November
1. - -	Present Final Analysis & PS&E: Park and Rec Commission MCC Planning Commission	December
2016		
1. - -	Submit IS/MND for Public Review: Present IS/MND @ Parks and Rec Commission Present IS/MND @ MCC Present IS/MND @ Planning Commission	January

# Questions?



#### Features

#### Trail width

- > 10 feet with 2 foot shoulders on each side
  - 5 foot wide travel lanes

#### Trail Surface

> Asphalt

Will preserve a surface easy for people to push strollers, wheelchairs; children to rollerblade and ride scooters

I Mirada West, Coastal Trail, Naomi Patridge Trail

- Safety Features
  - Lighting, sight distance, proximity to highway

# Alternative 2

- Opportunities
  - Easily accessed by residential neighborhoods
  - No highway crossings needed
  - Direct route to El Granada Elementary School
  - Most of the trail infrastructure already exists

Conflicts

- > Not a direct route
- Impacts to wetlands and willows
- Conflicts with vehicular traffic
- Potential impact to cultural resources

# Alternative 3

- Opportunities
  - Trail placement away from highway
  - Mirada West provides existing infrastructure for the trail

- Constraints
  - Located west of Highway 1 creating a need for highway crossings
  - Potential impacts to cultural resources
  - Conflicts with vehicular traffic

#### **Environmental Review**

- The Preferred Alternative will be evaluated as a "project" under the California Environmental Quality Act (CEQA) per Public Resources Code (PRC) §21065.
- CEQA Applies to a "Project":
- A "Project" is an activity which may cause a direct or reasonably foreseeable indirect physical change in the environment, and which is any of the following:
  - > An activity directly undertaken by any public agency
  - An activity undertaken by a person which is supported, in whole or in part, through contracts, grants, subsidies, loans or other forms of assistance from one or more public agencies,
  - An activity that involves the issuance to a person of a lease, permit, license, certificate or other entitlement for use by one or more public agencies.

## **Alternatives Analysis**

#### Cultural Documentation:

- > Archival research
- Native American communication
- > Field study
- Resource documentation
- > Reporting
- Biological Analysis

# **Alternatives Analysis**

- Which alternative best meets the project purpose?
- Which alternative provides for the most feasible route?
- Which alternative will people use the most?

#### Next Steps

- Initial Study (ISMND)
- Transportation Review
- 30% Construction Documents (November 2015)