

Poderi Crisci Passage Rock Waiheke Distilling Co. Man O' War Vineyards Refreshments/Lunch

Coromandel views. Reserve and tunnels, Stony Batter Historic

additions to the adventure Awaawaroa road are fun tunnels, Orapiu wharf and Reserve and the historic O' War Bay. Stony Batter Batter and then on to Man following signs for Stony O' War Road. Turn left, reach the turn-off to Man Waiheke Road until you From Onetangi, follow Directions



road -with some great downhill sections- to enjoy on portion of unsealed road first, continuing on sealed experienced in a clockwise direction, tackling the We recommend that this challenging route is

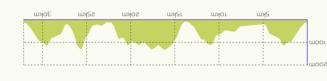
on their website. adventure on their farm and vineyard trails, bookable Man O' War Vineyards offers e-bike hire, a bike

Auckland, and the Coromandel Penisula. information on Fullers ferry services between Orapiu, but easily accessible. Check online for up-to-date Poderi Crisci and Orapiu Wharf are not on the loop,

War Vineyard, the Waiheke Gin Distilling Co. or cool off with a swim, or lunch and a drink from Man O' Man O' War Bay is a great midway stopping point to

tunnels and to Orapiu Bay. the Stony Batter Historic Reserve with WWII-era optional detours to the boulder-strewn landscape of a 23km loop, 16km of which is gravel. There are This ride is a 32 km round trip from Onetangi, including

Coromandel Peninsula make the hills worth it. more of Waiheke. Views across the Hauraki Gulf to the roads, this is the perfect day trip to get out and see strong legs and a bike geared for big hills and unsealed This ride is a gravel-lover's dream! If you've got



Ride time: Approx 2.5hrs Traffic: Public roads, no cycle lanes Surface: Sealed and unsealed roads (approx 16km gravel) Difficulty: Challenging - hills and gravel

Onetangi to Man O' War Loop - 32km

Far end adventure

Nudie Bay' at the west end LITTIE PAIM BEACh aka Forgot your togs? Visit Onetangi Straight.

world tamous vineyards on or visit one of the the free beach barbecues Have a picnic at any of at the Palm Beach lookout swim. Stop for the sea views Enclosure Bay for a quieter detour to Sandy Bay & Beach, Onetangi, optional Little Oneroa Beach, Palm

on the map. Follow the orange guide line

Sights



advisable for this route. Unless you are used to steep hills, an electric bike is

and calmer than the short bike lane from Little Oneroa with almost no vehicular traffic. This route is safer of the island, is the safer way to and from Oneroa, there is more traffic. The Esplanade, on the south side with sections of cycle lane and shared pathways but loop is along main roads, where the roads are wider, limited sections of cycle lane. The southern half of the roads that can be narrow, winding and steep. There are half of this loop is more scenic, on smaller residential You can ride this loop in either direction. The northern them a great stop for a swim during high or low tide.

Beaches along this route are north-facing, making with a detour.

Straight are on this route; others can be easily reached located vineyards. The vineyards on Onetangi beaches, as well as cafés, restaurants and the centrally This ride is the perfect introduction to Waiheke's



Ride time: Approx 1.5hrs Traffic: Main roads **Surface:** Sealed roads Difficulty: Moderate, but hilly

Matiatia to Onetangi Loop – 23km

Scenic beaches

Auckland Transport 09 355 3553 (roading, cycle paths, footpaths) Auckland Council 09 301 0101 (street cleaning, trees down) Reporting hazards Waiheke at cawaiheke@gmail.com. document this with photography. Contact Cycle Action

Vou can also report online on their respective websites.

report any major incidents to police, and where possible concerning situations for cyclists on Waiheke Island. Please do with us your near misses, dangerous spots and other It is important to report accidents on Waiheke. Please share Near misses, accidents & other concerns

of the lane, e.g. parked cars or unsafe surfaces. exercise your right to 'take the lane' and move to the center rights on the road. There are situations in which it is safer to Bicycles are legally considered vehicles, and have the same Your rights as a cyclist

for cycling in Aotearoa New Zealand. Walheke, especially after rain. Helmets are a legal requirement a predictable line. Loose gravel is a common occurrence on users by indicating clearly, making yourself visible and riding in road when it's safe to do so. Communicate with other road buses, trucks, motorcycles, and horses. Keep to the left of the Waiheke roads are shared with pedestrians, cyclists, cars,

and don't cycle against traffic in a cycle lane. change sides to access the wide shared paths with separators, only on one side of the road, as indicated on the map. Only and there are some shared pathways. Some cycle lanes are There are a few sections of road that have painted cycle lanes,

the ferry terminal with time to spare before ferry departure. on ferries are limited and cannot be booked ahead. Arrive at subject to a charge on the Sealink vehicle ferry. Bike spaces Bikes travel free on the Fullers ferry from Auckland and are Getting here



Board and bike businesses on the island. Waiheke Resources Trust, the Waiheke Local Action Waiheke members, Bike Box at the This map was made in collaboration with Cycle

dotted lines on the map! sportcuts' by finding the blue Check out our 'car-free

and pick a route that fits your level of confidence When planning your trip, see our suggested rides

businesses, rentals and mechanical support. tips for preferred routes, and the locations of bike into getting around Waiheke Island on a bicycle, with With this map we hope to offer you a local's insight

vineyards and breweries.

vistas, beaches, native bush, cafés, olive gardens, or are fit with a regular bicycle, you will find rewarding There is very little flat cycling, but if you have an e-bike, busy, some have cycle infrastructure, and some don't. winding roads; some roads are narrow, some roads are are gorgeous. There are many hills, some steep with Biking on Waiheke can be as challenging as the views

here" as you roll off the ferry. across the sea and signs that say "Slow down, you're famous for its vineyard-covered hills, glittering views insider's guide to cycling on the island. Waiheke is downtown Tamaki Makaurau/Auckland. This map is the Moana/Hauraki Gulf, only 35 minutes by ferry from Kia ora and welcome to Waiheke, pearl of Tikapa

METCOME



Waiheke Bike Map



www.cycleactionwaiheke.nz



Emergency numbers

Emergency: Ambulance, Fire, Police | 111 Police: (Non-emergency) | 105 Police Station: 104 Ocean View Road

Medical centres:

Waiheke Medical Centre | 09 372 3111 132 Ocean View Road, Oneroa

Piritahi Hau Ora | **09 372 0022** 54 Tahatai Road, Oneroa

Ostend Medical Centre | 09 372 5005 132 Ocean View Road, Oneroa

Ferry services:

Fullers360 Ferry | **09 372 8305** Matiatia wharf | fullers.co.nz

Sealink Vehicle Ferry | **09 300 5900**

Bicycle repair & rental

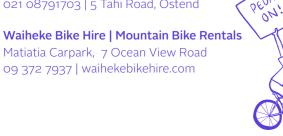
Bikes & Beyond | E- Bike Repair & rental Rentals and repair shop located in Oneroa village 022 0502233 | 108 Ocean View Road, Oneroa

E-Ride by Waiheke Bike Shop

Rentals Located on Matiatia Wharf 021 818 001 | waihekebikeshop.co.nz

Waiheke Cycles | Repair, Sales, Rentals 021 08791703 | 5 Tahi Road, Ostend

Matiatia Carpark, 7 Ocean View Road



Mountain biking

Rangihoua tracks | Onetangi Sports Park & Whakanewha Regional Park

There are six trails forming two loops in Rangihoua hill mountain bike area that are well sign posted from the Onetangi Sports Park area. The trails include a Family Ride - an excellent introduction to mountain biking. The Waiheke Mountain Bike Club volunteers have done many hours of work to make these trails a reality and offer a range of track experiences for mountain biking.

The Whakanewha Regional Park bike trails are also accessible from this area, specifically Central Track, Tarata Track, Dotties & Cathedral Track. Not all tracks in Whakanewha are bike tracks so stick to those designated for bikes. These are suitable for mountain bikes only.

Whakanewha Regional Park is also home to the only public campground on Waiheke Island, Poukaraka Flats campground, bookable via Auckland Council website or by calling **09 366 2000** option 1.

Visit www.wmbc.co.nz to find out more abo mountain biking on Waiheke.

Photo by Carter Moorse















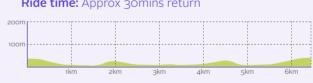
SEE DETAILED MAP ON REVERSE

Family ride

Oneroa to Surfdale return — 6.5km

Difficulty: Easy

Surface: Mostly sealed road, some gravel road Traffic: Low traffic residential roads Ride time: Approx 30mins return

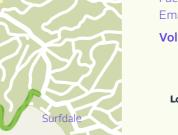


Directions: Follow the green guide line on the map.

For cyclists wanting a less challenging ride, or wanting to take kids on a safe route, the family ride is a suitable option.

This ride follows the back roads of Oneroa/Blackpool to Surfdale via The Esplanade. The Esplanade is a cycling and walking. It is a safer way to get from Oneroa to Surfdale and vice versa, and it cuts out a couple of big hills as an added bonus.

In Surfdale you can visit the beach (high tide swimming only), playground, art gallery or a café. Te Huruhi School and Waiheke High School are easily accessible from here as well. In Surfdale there is the option to stick to the waterfront and ride along the Surfdale Reserve footpath - take care when sharing the track with pedestrians.



Cycle Action Waiheke Cycle Action Waiheke (CAW) has been in existence for

As a Bike Auckland Bike Burb and original member of the Cycle Action Network, we advocate for safe cycling infrastructure and create community for people on bikes.

over two decades and holds regular meetings

CAW organizes bike events during Biketober and offers monthly social rides with a variety of themes. CAW co-created Bikebox, a community bike repair hub.

We welcome new members, supporters and volunteers. facebook.com/Cycleactionwaiheke

cawaiheke@gmail.com cycleactionwaiheke.nz

DIVEDOV



Bikebox is a Cycle Action Waiheke, with Waiheke Resources Trust, initiative set up with funding from the Waiheke Local Board and Auckland Transport. We're a community bicycle repair hub, helping you fix and maintain your bike and keeping more bikes on the road for longer. We are an inclusive space where you can come and ask all the questions, or where you can use the tools to work on your bike. Bikebox is open every Saturday and Sunday from 12-4pm. Follow us on Facebook for up-to-date hours.

Facebook and Instagram: @bikeboxwaiheke Email: bikeboxwaiheke@gmail.com

Volunteer sign-ups welcome!







